BOUCHARD B120 RELEASE SHORELINE SEGMENT SUMMARY



5 Lan Drive, Suite 200 Westford, Massachusetts 01886 Tel. (978) 692-1114 Fax (978) 692-1115

GeoInsight Project Number 3871-002

SEGMENT IDENTIFICATION: W1C-12

SEGMENT NAME: Converse Point East

SEGMENT LOCATION: Marion, Massachusetts (Map attached)

MAXIMUM DEGREE OF INITIAL OILING: Moderate (Oiling Score: 2.63)

SEGMENT INSPECTION STATUS: Did not pass IRAC inspection on 08/08/2003, further treatment was not considered feasible. Passed MCP IRA Activities on 06/29/2004.

SITE-SPECIFIC INFORMATION

PHYSICAL CHARACTERISTICS:

Primary Shoreline Type/ Geology:

• 1C: Mixed sand and gravel (pebble to boulder) and rip rap groins (jetties.)

Secondary Shoreline Type/ Geology:

- 1D: Rip rap seawalls, bulkheads, piers, docks, and pilings; and
- 1F: Salt marshes.

Hydrogeology:

• Sippican Harbor is located to the north and Buzzards Bay to the south and southeast.

Bedrock Geology:

 Bedrock underlying this segment is identified as undivided granite, gneiss, and schist (Zen, 1983).

ENVIRONMENTAL SENSITIVE RECEPTORS (Identified within 500 feet of segment):

Aquifer: None at segment.

Protected Open Space: None at segment.

<u>Public Ground Water Supply Wells</u>: None at segment. <u>Public Surface Water Supply Wells</u>: None at segment.

Areas of Critical Environmental Concern (ACEC): None at segment.

Vernal Pools: None at segment.

<u>Priority Habitats of Rare Species</u>: Adjacent to segment: Buzzards Bay aquatic environment. <u>Estimated Habitats of Rare Wildlife</u>: Adjacent to segment: Buzzards Bay aquatic environment.

Floodplains: At segment: 100-year floodplain.

HUMAN SENSITIVE RECEPTORS (Identified within 500 feet of segment):

<u>Segment Use</u>: Private beach, rocky shore, and marsh. Residential dwellings are located within 500 feet of the segment. Portions of segment appear to be accessible via roadway.

Frequency of Use: Presumed to be year round residential use.

SUMMARY OF INSPECTION ACTIVITIES

WRF INSPECTIONS

(Wildlife Field Reconnaissance- Shoreline or On-Water Observations; Bird Transect Study.)

WRF inspections pertaining to this segment were not conducted.

NRDA FIELD ACTIVITIES SUMMARY

(Natural Resource Damage Assessment)

Note: Includes Shoreline Cleanup Assessment Team (SCAT) inspections and activities. SCAT forms were completed by field inspection teams working under the direction of Unified Command.

DATE	SUMMARY OF INFORMATION RECORDED BY INSPECTION TEAM
05/20/2003	Shellfish tissue samples collected and analyzed.
05/21/2003	Surface oil (less than 1% coverage) at the segment was observed primarily in the middle
	intertidal zone and on a jetty.

IRAC INSPECTIONS

(Unified Command Immediate Response Action Completion inspections and activities)

DATE	SUMMARY OF INFORMATION RECORDED BY INSPECTION TEAM
08/08/2003	Evidence of oil was not observed on the majority of segment. Some tacky splatter on rocks and
	boulders was observed, and noted to be difficult to access. Segment did not meet IRAC criteria
	endpoints but further treatment was not considered to be feasible.

MCP FIELD ACTIVITIES SUMMARY

(Massachusetts Contingency Plan inspections and activities under the direction of the Licensed Site Professional-of-Record.)

SUMMARY OF INFORMATION RECORDED BY INSPECTION TEAM
Site reconnaissance: MADEP reported "soft but not sticky oil - easily removable with rags and
wire brushes. One person could do this in one to two hours." Shoreline inspection performed
with MADEP and trace sporadic tacky splatter (dime to quarter size) was found and scraped
where feasible. A total of approximately 1/4 pound of residual oil was removed.
Tarballs (1 to 4 inches in diameter) were found and removed from shoreline marsh grass in the
lower and middle intertidal zones between N41°41.127' W70°45.079' and N41°41.025'
W70°45.110' (an approximate 40 foot long area). Approximately 30 feet south of this location,
dried splatter (primarily approximately 2 inches in diameter) was observed, and a cluster of dried
splatter (dime-size to 1 inch in diameter) was observed within a 10 foot square area on a seawall
near the south endpoint of the segment. Splatter was removed where feasible.

Note

- 1. GeoInsight did not receive IRA citizen calls pertaining to this segment.
- 2. MADEP = Massachusetts Department of Environmental Protection

TABLE 1 SAMPLE SUMMARY

BUZZARDS BAY, MASSACHUSETTS

SEGMENT: W1C-12

Converse Point East, Marion

Sample ID	Date	, Matrix Analysis Laboratory ,	Analysis	Laboratory	Sampling	Sample Location Coordinates		Sample Location	Comments
•	Collected		Program	Latitude	Longitude	Description			
MOMA-SS-1-A, B, and C	5/20/2003	Tissue	РАН	B&B	NRDA Pre- Assessment	N41°40.814'	W71° 15.089'	27 Mooring Road	Shellfish - Softshell clam

NOTES:

1. B&B: B&B Laboratories.

TABLE 2 SUMMARY OF ANALYTICAL RESULTS BUZZARDS BAY, MASSACHUSETTS

SEGMENT: W1C-12 Converse Point East, Marion

	MOMA-SS-1-A, B, and C			
Analyte	Softshell Clam			
Analyte				
DATE COME CINE	5/20/2003			
PAH by GC/MS-SIM				
by method 8270C				
Naphthalene	0.0037			
2-Methylnapthalene	0.0037			
Acenaphthylene	0.0003j			
Acenaphthene	0.0004			
Fluorene	0.0006			
Phenanthrene	0.0043			
Anthracene	0.0003			
Fluoranthene	0.0086			
Pyrene	0.0066			
Benzo(a)anthracene	0.0016			
Chrysene	0.0095			
Benzo(b)fluoranthene	0.0012			
Benzo(k)fluoranthene	0.0011			
Benzo(a)pyrene	0.0006			
Indeno(1,2,3-c,d)pyrene	0.0003j			
Dibenzo(a,h)anthracene	0.0001j			
Benzo(g,h,i)perylene	0.0005			
Total PAH	0.257			

NOTES:

- 1. Results in mg/Kg (milligrams per kilogram).
- 2. EPH: Extractable Petroleum Hydrocarbons.
- 3. ND(x): Constituent not detected at practical quantitation limits (PQL) noted in parentheses.
- 4. PAH by GC/MS-SIM: Polynuclear Aromatic Hydrocarbon analysis by Gas Chromatography/Mass Spectrometry with Selected Ion Monitoring.
- 5. j: Estimated concentration/ detected below standard laboratory reporting limits.
- 6. Bold values exceed laboratory PQL.



NATURAL HERITAGE AND ENDANGERED SPECIES MAP

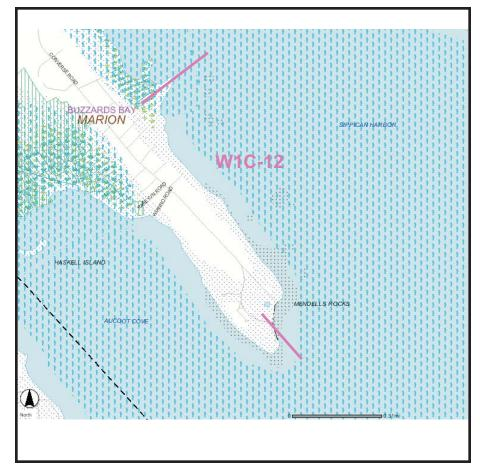


LEGEND

NHESP 2005 MA PRIORITY HABITATS FOR STATE-PROTECTED RARE SPECIES

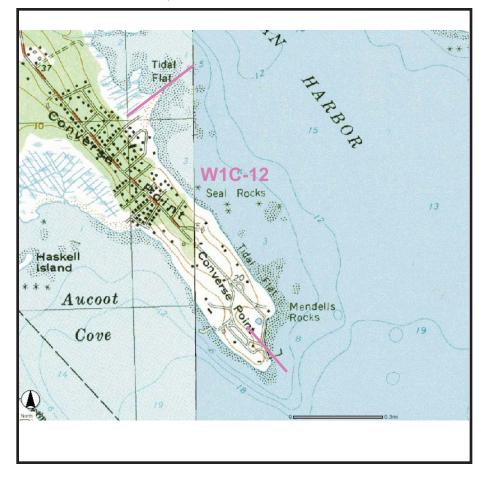
NHESP 2005 MA ESTIMATED HABITATS OF RARE WILDLIFE

2IE PRIORITY RESOURCE MAP

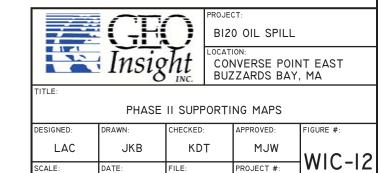




TOPOGRAPHIC MAP



AS SHOWN



3871-002

01/25/06 3871WIC-12

