Appendix 5: Mattapoisett Potential Restoration Sites

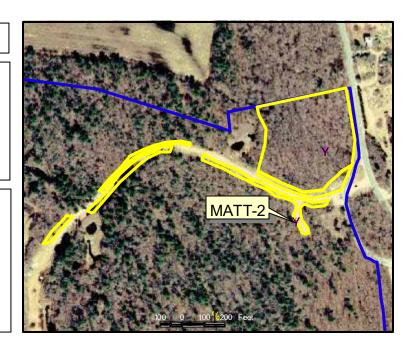
**Disturbance Type:** Fill **Disturbed Area:** 1.1 acres

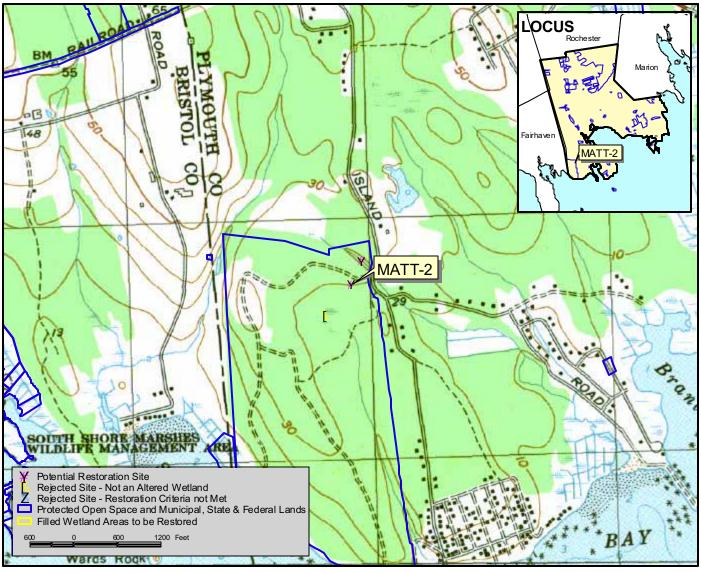
**Owner:** Commonwealth of Massachusetts, Department of Conservation and Recreation

**Assessors' Lot Number: 13-9** 

Cubic Yards of Fill to be Removed: 3,700

Comments: The area is within the Natural Heritage and Endangered Species Program's 2003 Priority Habitat for Rare Species. A stormwater basin was constructed on the site and utilized as a breeding area for vernal pool species. A "restoration" project filled the basin.





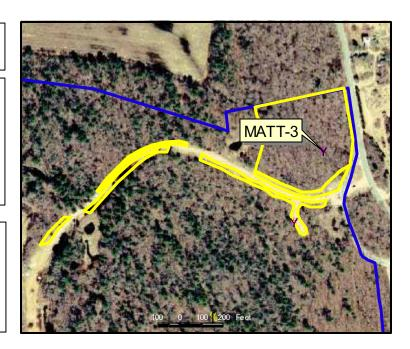
**Disturbance Type:** Fill **Disturbed Area:** 3.6 acres

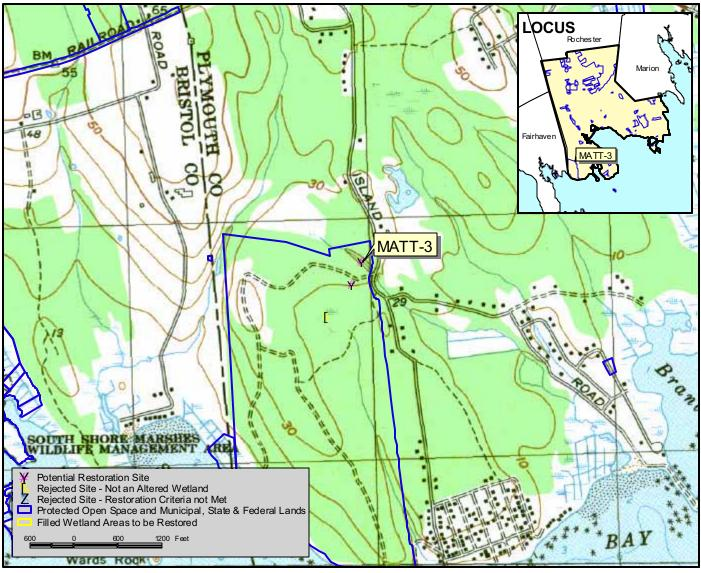
**Owner:** Commonwealth of Massachusetts, Department of Conservation and Recreation

**Assessors' Lot Number:** 13-9

**Cubic Yards of Fill to be Removed:** 0

**Comments:** The area is within the Natural Heritage and Endangered Species Program's 2003 Priority Habitat for Rare Species. There is easy access to the drainage pipe.





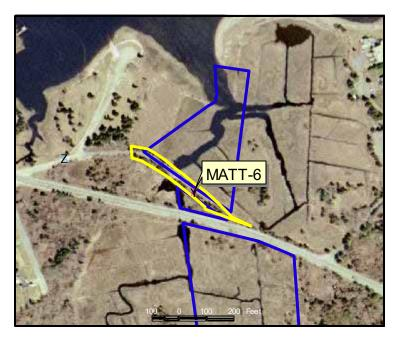
**Disturbance Type:** Fill **Disturbed Area:** 0.4 acres **Owner:** Town of Mattapoisett

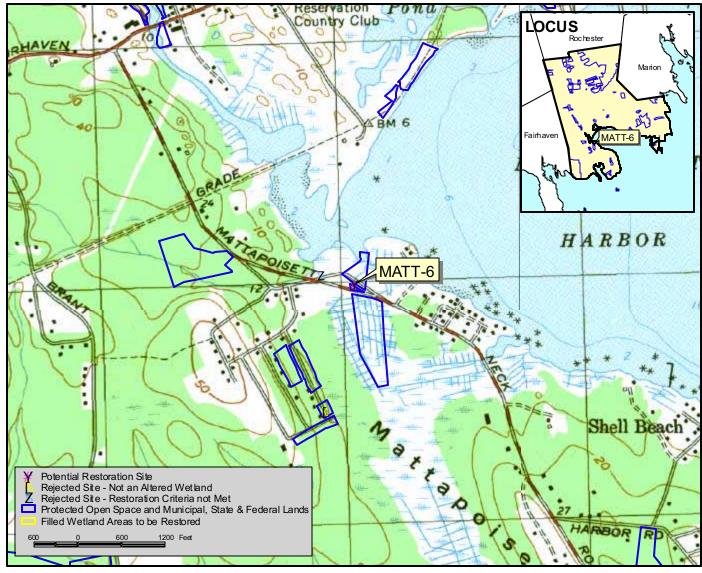
Assessors' Lot Number: N/A - Old Road;

Layout for Mattapoisett Neck Road

Cubic Yards of Fill to be Removed: 2,000

Comments: Removal of the tidal restriction is currently being studied by CZM. The waterline to the southern portion of Mattapoisett Neck is under this section of road. The eastern end of this site has been used as a stone dump.





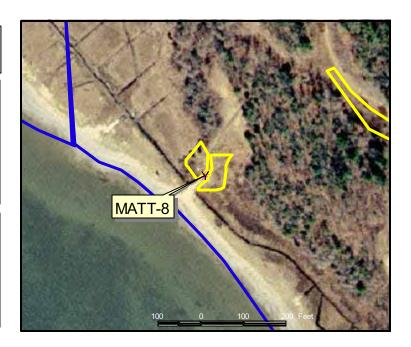
**Disturbance Type:** Fill **Disturbed Area:** 0.1 acre

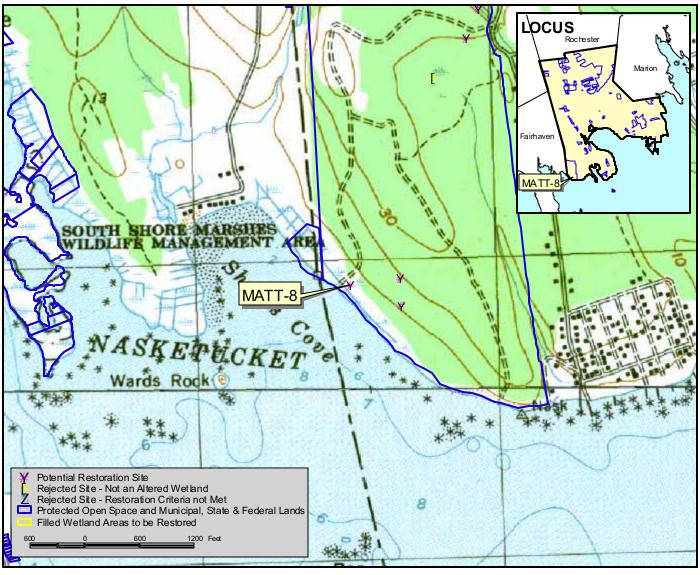
**Owner:** Commonwealth of Massachusetts, Department of Conservation and Recreation

**Assessors' Lot Number: 14-2** 

Cubic Yards of Fill to be Removed: 450

**Comments:** This site contains fill composed of dirt and large rocks. There is easy access to the site and sufficient disposal sites nearby.





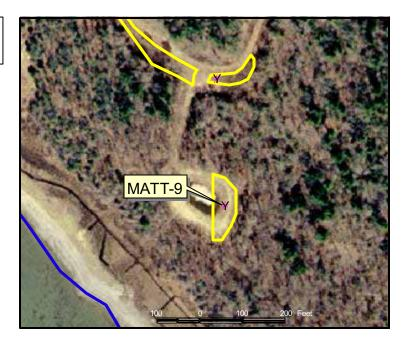
**Disturbance Type:** Fill **Disturbed Area:** 0.2 acres

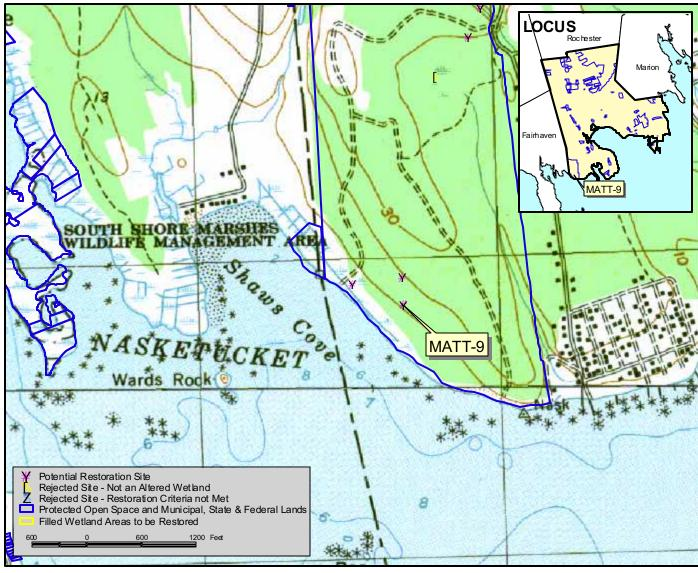
**Owner:** Commonwealth of Massachusetts, Department of Conservation and Recreation

Assessors" Lot Number: 14-2

Cubic Yards of Fill to be Removed: 730

**Comments:** The pond shown on the photo at right has been filled as part of a restoration project. The fill has impacted the adjacent wetland. There is easy access to the site and sufficient disposal sites nearby.





**Disturbance Type:** Fill **Disturbed Area:** 0.2 acre

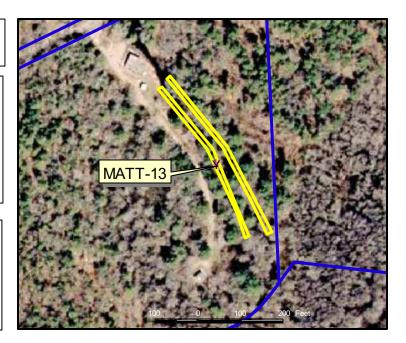
Owner: Town of Fairhaven, Water

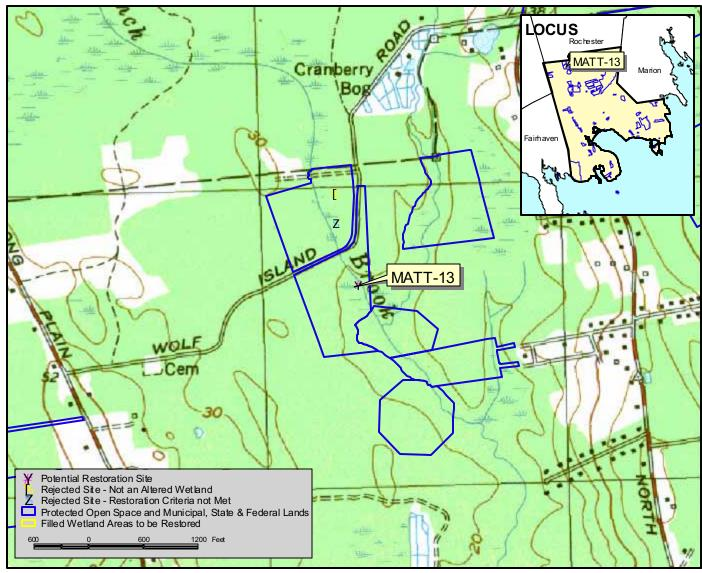
Department

**Assessors' Lot Number: 25-20** 

Cubic Yards of Fill to be Removed: 1,300

CommentsArea: The area is within the Natural Heritage and Endangered Species Program's 2003 Priority Habitat for Rare Species and a Public Water Supply Zone II.





**Disturbance Type:** Fill **Disturbed Area:** 0.3 acre

Owner: Town of Mattapoisett Housing

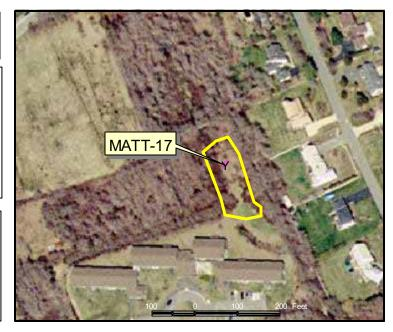
Authority

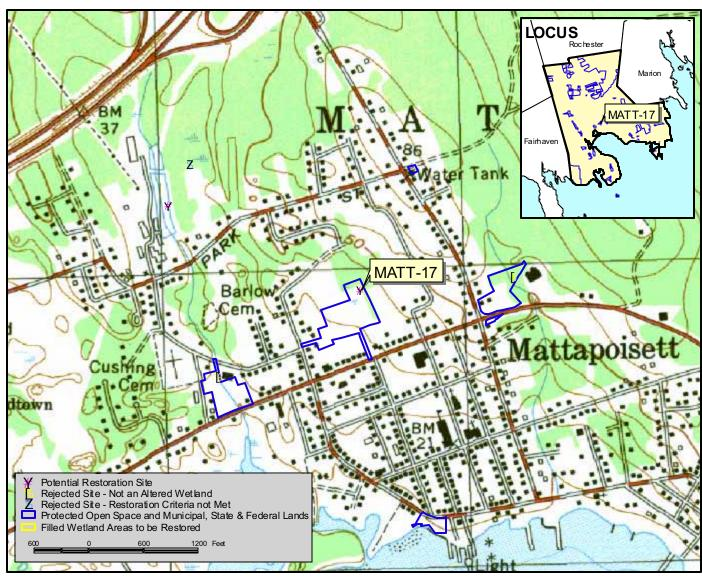
Assessors' Lot Number: 16-91

Cubic Yards of Fill to be Removed: 2,000

**Comments:** The fill appears to be the type

associated with a piggery.





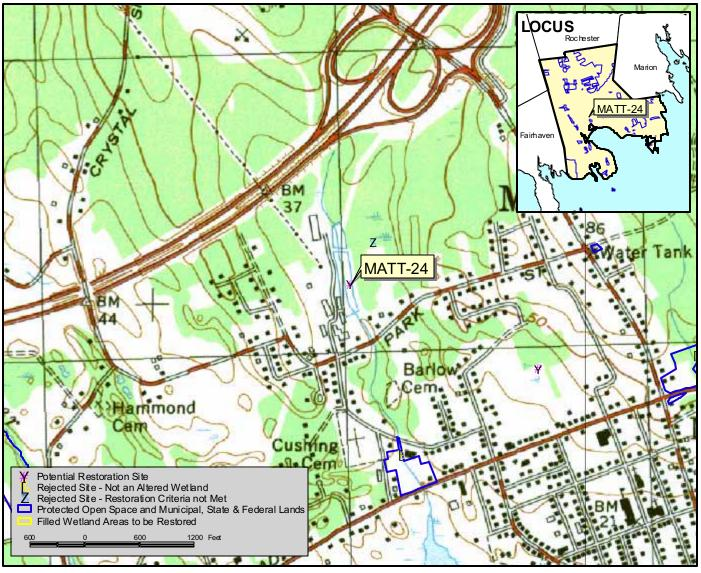
Disturbance Type: Abandoned Bog

**Disturbance Area:** 6.6 acres **Owner:** Linda Brownell **Assessors' Lot Number:** 17-3

**Cubic Yards of Fill to be Removed:** 0

**Comments:** The bog is within the Natural Heritage and Endangered Species Program's 2003 Priority Habitat for Rare Species.





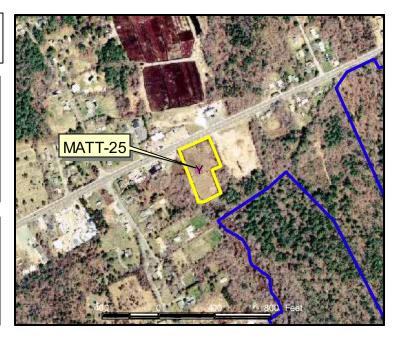
Disturbance Type: Abandoned Bog

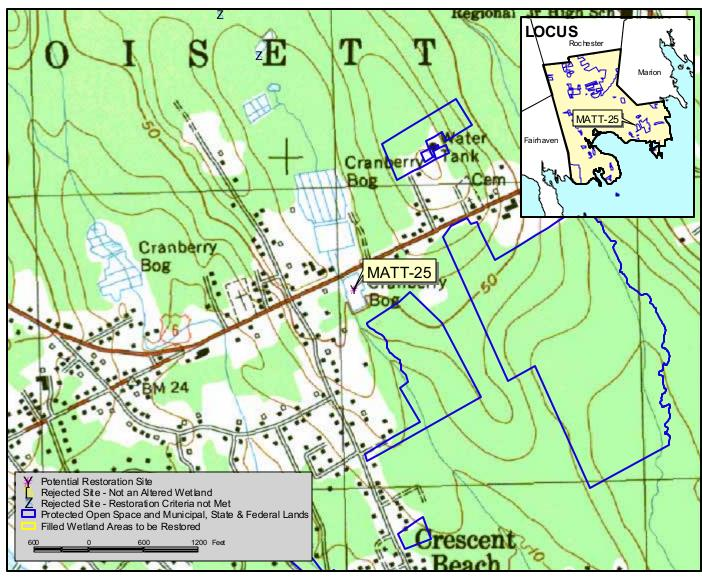
**Disturbed Area:** 1.9 acres **Owner:** Carl F. Hubacheck **Assessors' Lot Number:** 5-130

**Cubic Yards of Fill to be Removed:** 0

**Comments:** There is easy access to this site

from Route 6 (Marion Road).





**Disturbance Type:** Fill **Disturbed Area:** 0.2 acre

**Owner:** Commonwealth of Massachusetts, Department of Conservation and Recreation

**Assessors' Lot Number: 14-2** 

Cubic Yards of Fill to be Removed: 370

**Comments:** This site was filled as part of a restoration project. There is easy access to the site and sufficient disposal sites nearby.

