Appendix 6:	Westport	Potential	Restoration	Sites
-------------	----------	------------------	-------------	--------------

Disturbance Type: Fill

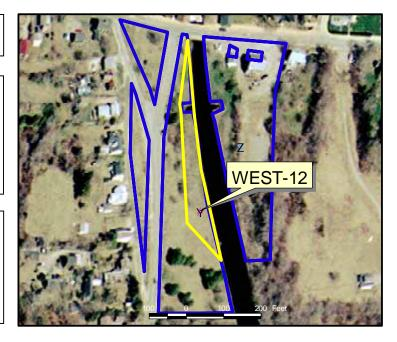
Disturbed Area: 21,452 square feet **Owner:** Town of Westport, Landing

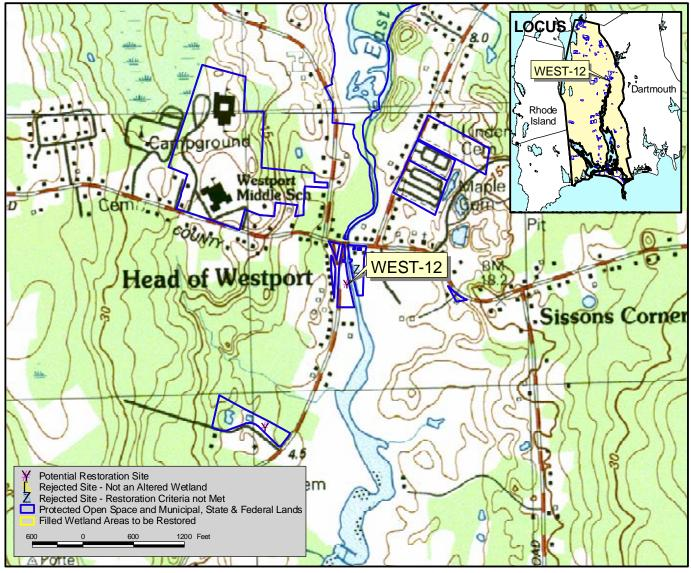
Commission

Assessors' Lot Number: 229-40

Cubic Yards of Fill to be Removed: 1,589

Comments: This freshwater tidal restoration project may interfere with the use of the property. This site was filled several hundred years ago. This "landing" is now used as a park area.





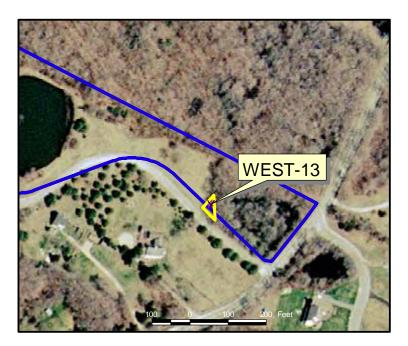
Disturbance Type: Fill, rocks **Disturbed Area:** 989 square feet **Owner:** Westport Land Conservation

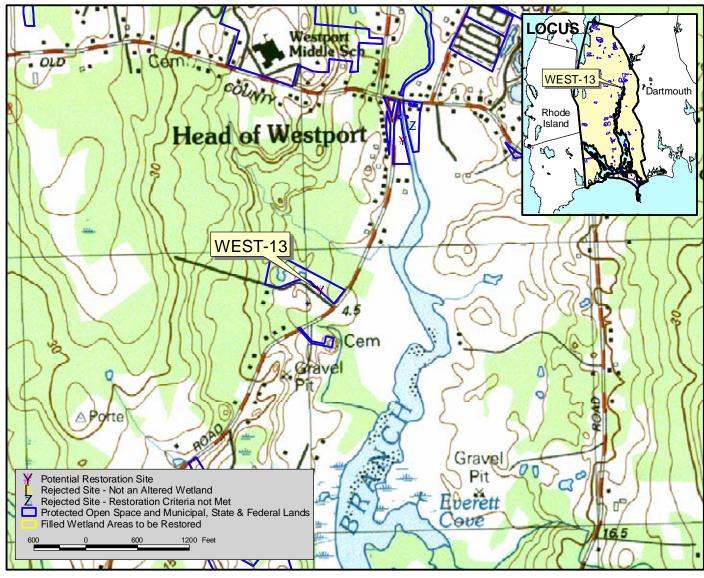
Trust

Assessors' Lot Number: 229-85

Cubic Yards of Fill to be Removed: 147

Comments: This freshwater site has been used as a stone dump that may predate the subdivision construction. Stones may be disposed of at Westport Sand and Gravel.





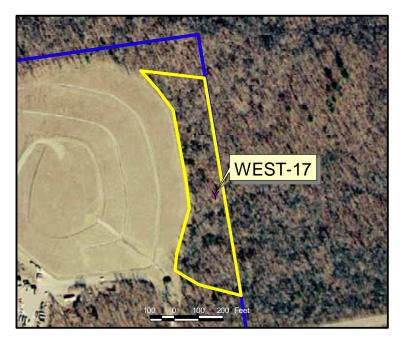
Disturbance Type: Fill, silt & sand **Disturbed Area:** 251,204 square feet **Owner:** Town of Westport, Board of

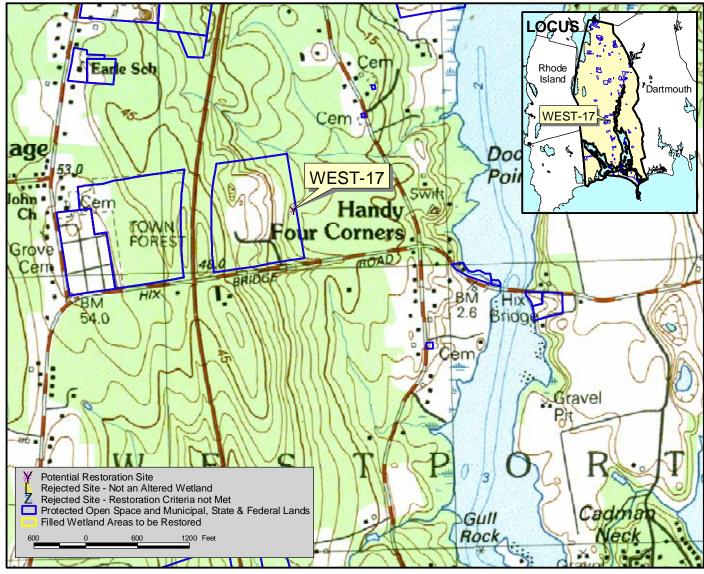
Health

Assessors' Lot Number: 251-22 Cubic Yards of Fill to be Removed:

18.608

Comments: Historic filling on this freshwater site is the result of a sediment plume from the old Westport landfill. Work would have to be done when the ground is dry as it is <u>very</u> soft in the wet season.





Disturbance Type: Fill

Disturbed Area: 2,591 square feet

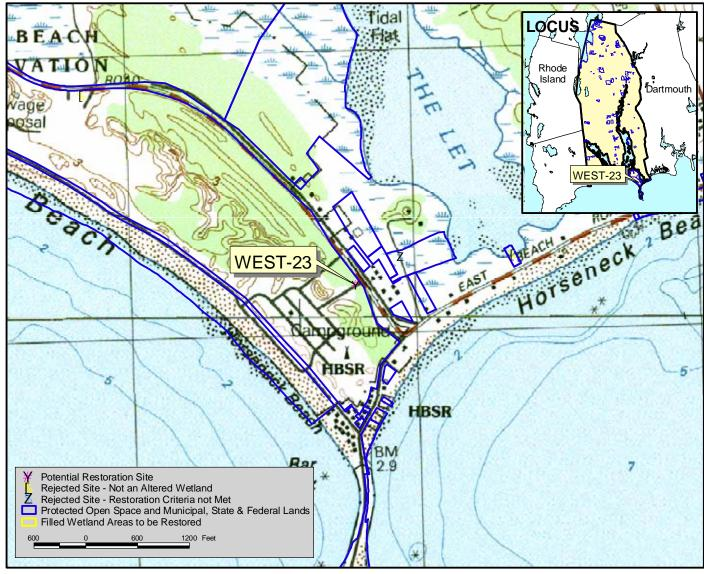
Owner: Commonwealth of Massachusetts, Div. of State Parks & Recreation (DSPR)

Assessors' Lot Number: 283-14

Cubic Yards of Fill to be Removed: 384

Comments: This freshwater site is an abandoned access road at the Horseneck Beach State Reservation. Access is good and year round. The old road layer contains some asphalt.





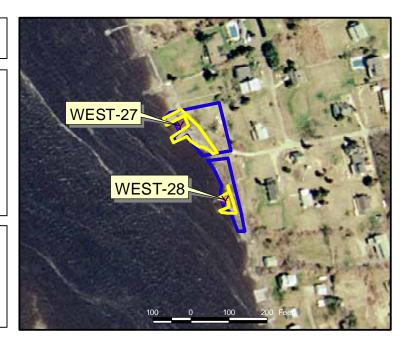
Disturbance Type: Cropping, mowed, fill **Disturbed Area:** 4914 (27) & 1183 (28)

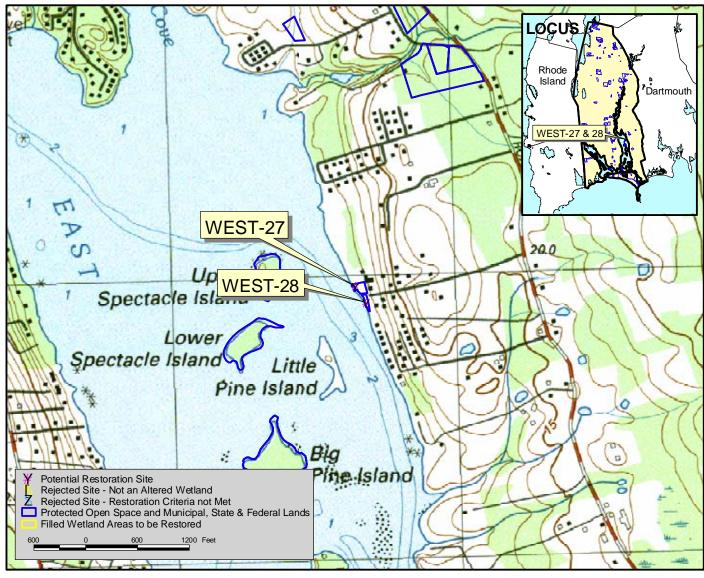
square feet

Owner: Westport Land Conservation Trust Assessors' Lot Numbers: 261-77 & 72 Cubic Yards of Fill to be Removed: 546

(WEST - 27) & 88 (WEST - 28)

Comments: These potential open water restoration sites are used as shore access by neighboring residents. Much of the fill can be removed and maintain present site functions.





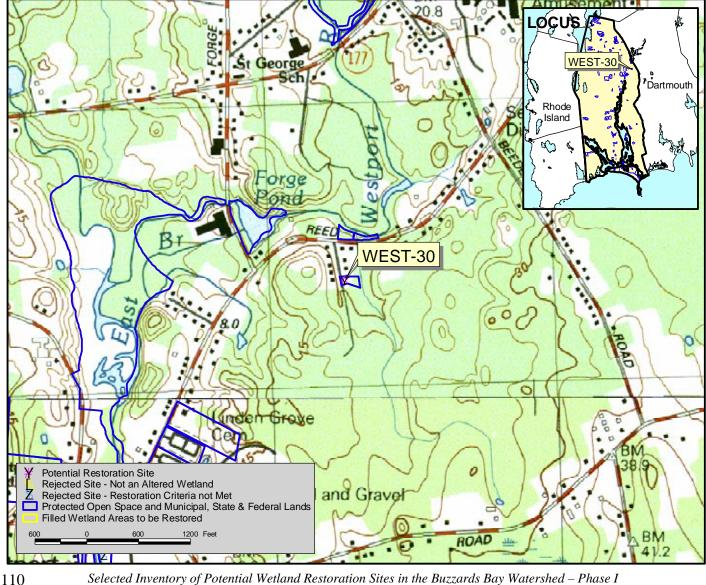
Disturbance Type: Fill, large stones **Disturbed Area:** 4,849 square feet

Owner: Town of Westport **Assessors' Lot Number: 227-43**

Cubic Yards of Fill to be Removed: 718

Comments: This freshwater site appears to have been created when the subdivision was built and the site was used as a stone dump. Stones can be disposed of down the road at Westport Sand and Gravel.





Disturbance Type: Cropping, pasture **Disturbed Area:** 9,968 square feet

Owner: Town of Westport Assessors' Lot Number: 246-18

Cubic Yards of Fill to be Removed: 0

Comments: This freshwater site is a small pasture area bounded by stone walls. The property, known as the "Poor Farm," has an extensive pasture area that could replace lost agricultural use should this site be remediated.



