

Low Impact Development Practices and Smart Growth

An Introduction for Town Officials

John Rockwell, Wetland Specialist Buzzards Bay Project National Estuary Program

November 6, 2004



Acknowledgements

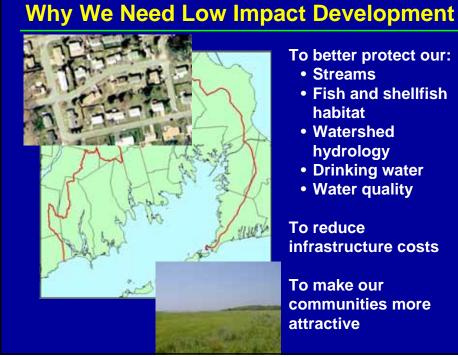
This presentation is an overview of Low Impact Development (LID) and how it can be used to help protect and restore the water quality and biological resources of Massachusetts. LID is being used throughout the country. This presentation is largely taken from a presentation from the Puget Sound Action Team's 2001 conference "Low Impact Development in Puget Sound." Additional slides have been taken from presentations at the Council of Governments LID Conference "Putting the LID on SWM" held September 21-23, 2004. The conference proceedings are one of this workshop handouts. Additional Information and graphics have been downloaded from various websites. Links to those websites have been provided on the CD provided by the Buzzards Bay Project, www.buzzardsbay.org/lid.htm.

Low Impact Development

An innovative, ecosystem-based approach to land development and stormwater management

Presentation Highlights

- Why We Need Low Impact
 Development
- Goals and Basic Principles
- Common Practices
- Projects and Studies



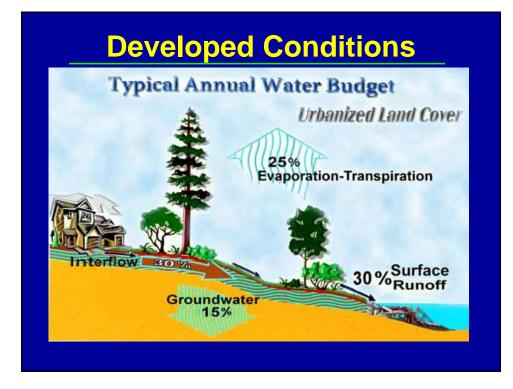
To better protect our:

Fish and shellfish

infrastructure costs

communities more









Rapid catchment of runoff leads to....

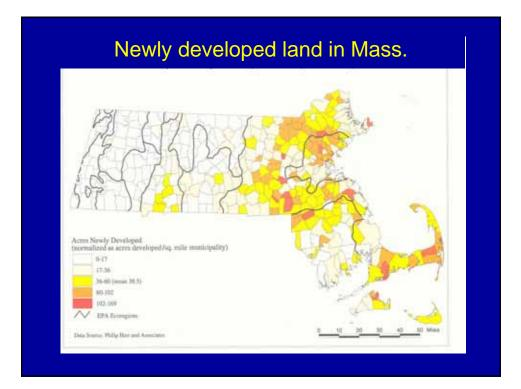




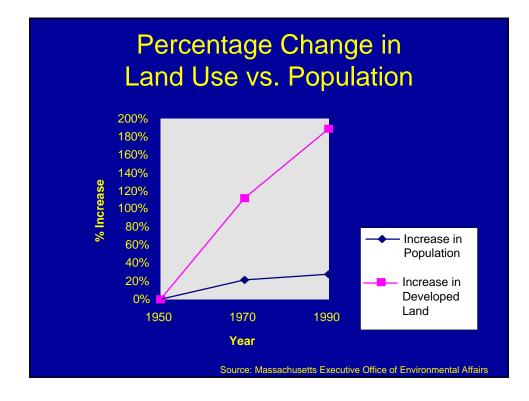


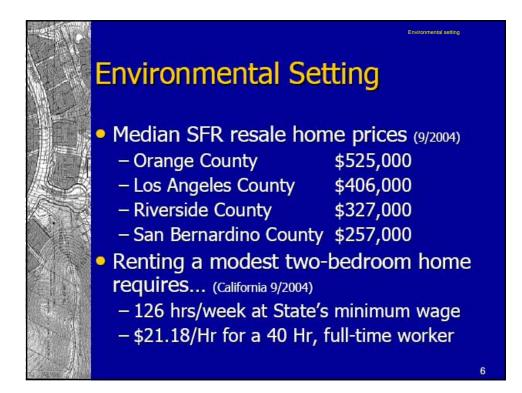


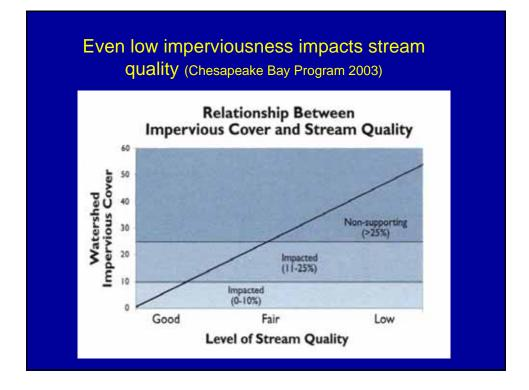












Imperviousness and Stream Quality in Montgomery Co., Maryland (Blaha et al., 2001) Quality measured by fish and benthic IBI scores Influence of imperviousness mediated by forested buffer quality between 6% and 28%

- Detectable impacts commence around 6%
- All streams are in poor condition where imperviousness >28%

Impacts of Impervious Area

- Increased Rate of Runoff
 - Flash Flooding
- Increased Volume of Runoff
 - Reduced Infiltration
 - Increased Streambank Erosion
- Increased Pollutant Loadings
 - Temperature Changes
 - Loss of Aquatic diversity

Levels of Imperviousness


(NRCS Urban Hydrology for Small Watersheds, 1995)


- Low density residential = 20%
- High density residential = 38-65%
- Commercial and business = 85%
- Industrial = 75%




Conventional Storm Water Basins











Standard WQ Treatment For Storm Water

Treat the "Water Quality Storm" to eliminate the "first flush" pollutants.

Require a limited amount of Infiltration.

Theory of the *80% TSS Removal Requirements

Nationwide Standard

•First Focused predominantly on Agricultural Runoff, (now everywhere)

•90% of Storms, 90% of TSS

•Many other pollutants "cling" to the soil particles

Problems with Focus on the Water Quality Storm

•20% of Pollutants "pass through" during the generation of the WQV

•Developed sites now generate runoff in the smaller storms

Runoff Generation in Predevelopment Conditions

- •A soils no runoff until 7.5 inches
- •B soils no runoff until 3.0 inches
- •C Soils no runoff until 1.8 inches
- •D Soils no runoff until 1.3 inches

Overview - Development and Storm Water

- Conventional development trends
 and storm water
 - dispersed development has translated into more impervious surface per project
 - collection of storm water from impervious surfaces creates faster flow, higher temperatures and more pollutants
 - as older areas abandoned, watershed must handle effects of old & new development footprint plus effects of crumbling infrastructure



How can we make residential developments function hydrologically like natural systems



Primary Goal of LID

• Hydrologically functional landscaping

- Increase foliage interception
- Increase infiltration
- Increase soil moisture storage capacity
- Slow down runoff flow
- Moderate temperature
- Encourage plant uptake of contaminants



Basic LID Principles

- 1. Conserve natural areas
- 2. Minimize development impacts
- 3. Maintain site runoff rate
- 4. Use integrated management practices
- 5. Implement pollution prevention, proper maintenance and public education programs

1. Conserve Natural Areas



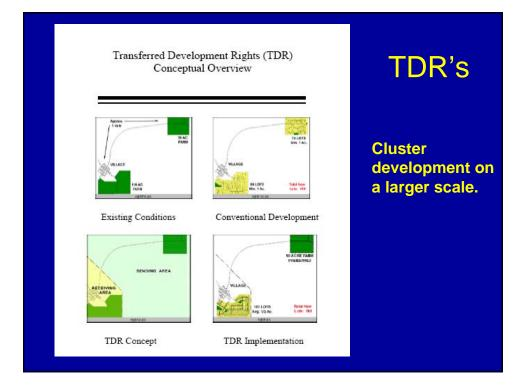
- Conservation of drainages, trees & vegetation
- Land use planning
- Watershed planning
- Habitat conservation plans
- Stream & wetland buffers

Impervious Reduction by Clustering on an 80 Acre Site

2 acre lot size has 12% impervious cover.

A 80 Acre site of 40 - 2 acres has 7.2 acres of impervious cover.

A 80 acre site of $40 - \frac{1}{4}$ acre sites has 3.8 acres of impervious cover. Overall imperviousness has been reduced to 3.8 acres.



2. Minimize Development Impacts

- Reduce storm pipes, curbs and gutters
- Preserve sensitive soils
- Cluster buildings and reduce building footprints
- Reduce road widths
- Minimize grading
- Limit lot disturbance
- Reduce impervious surfaces





3. Maintain Site Runoff Rate

- Maintain natural flow paths
- Use open drainage
- Flatten slopes
- Disperse drainage
- Lengthen flow paths
- Save headwater areas
- Maximize sheet flow



4. Integrated Management Practices

- Small-scale stormwater controls
- Distributed throughout site
- Maintain flow patterns, filter pollutants and re-create or maintain hydrology

5. Pollution Prevention Maintenance & Education

- Homeowners, Industry and Businesses
- Proper use & disposal of hazardous chemicals
- Use of non-toxic alternatives
- Preventive, routine maintenance
- Educational brochures, manuals & workshops




Common Integrated Management Principals

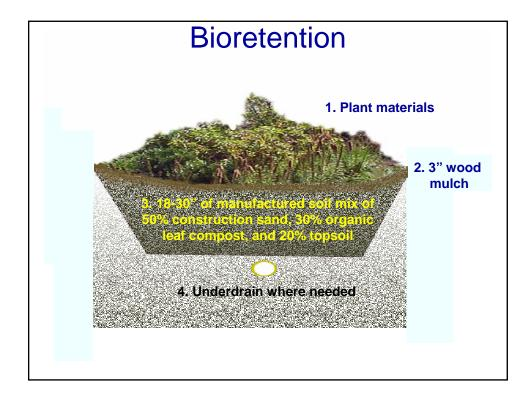
• Control volume at the source

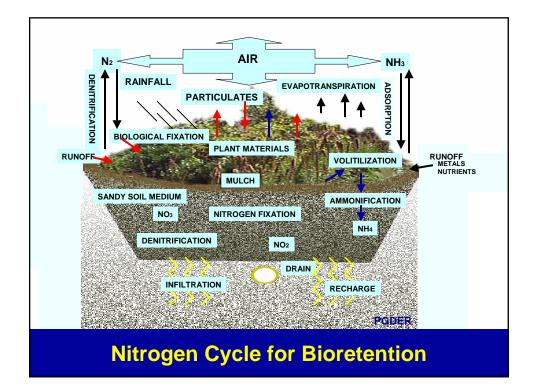
- Increase interception
- Increase on-site retention
- Encourage infiltration
- Simple is safe
 - Use natural soil and vegetation
 - Avoid labor-intensive mechanical devices
 - Distribute maintenance among site users





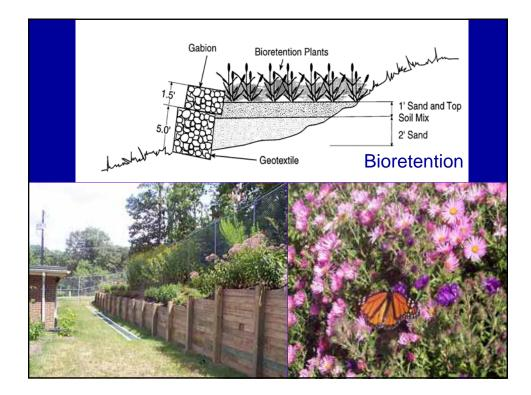












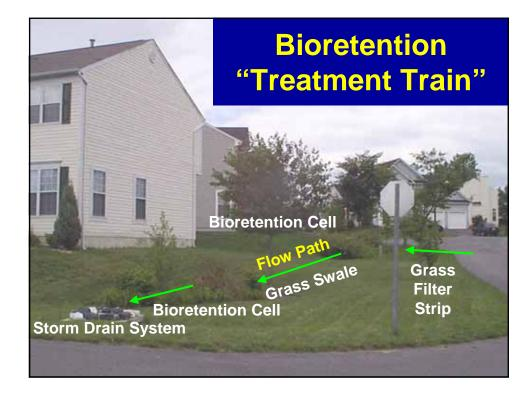


















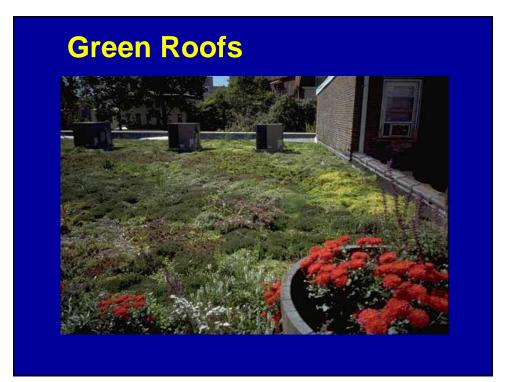


"Permeable Pavement"

A failed application caused by compaction and lack of maintenance.



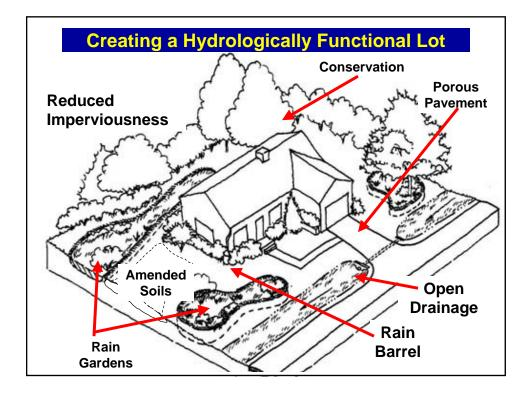


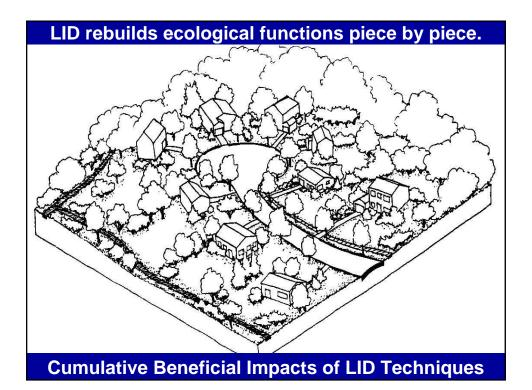
















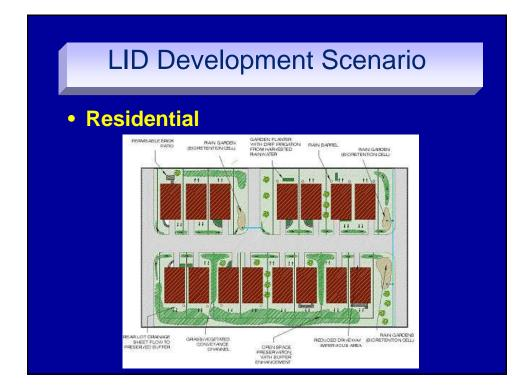
Tree conservation • Rain gardens Narrower streets • Open drainage On-lot detention storage and infiltration

Comparing LID and Conventional Development

Conventional Development

LID Subdivision

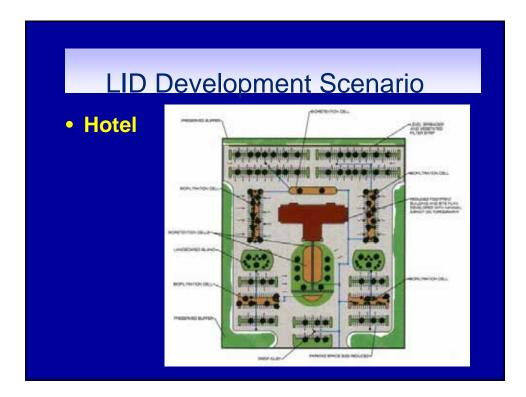


























LID Implementation

- Identify and develop applicable regulations and requirements
- Use drainage/hydrology as a design foundation
- Allow designs that reflect conservation plans
- Reduce site imperviousness and minimize directly connected impervious areas
- Use sustainable integrated management practices
- Develop pollution prevention, maintenance, public outreach and education programs

Summary

- Development and stormwater runoff have degraded streams, fish habitat and water quality for your Town.
- LID is a new approach to land development and stormwater management that helps protect water resources and watershed hydrology.
- We're gaining a better understanding of how LID can be used to protect the environment, reduce costs and make our communities more attractive.

For More Information

- The Low Impact Development Center
 <u>http://www.lowimpactdevelopment.org</u>
- Center for Watershed Protection's Stormwater Center <u>http://www.stormwatercenter.net/</u>
- U.S. Environmental Protection Agency
 <u>http://www.epa.gov/owow/nps/urban.html</u>
- UW Center for Urban Water Resources
 <u>http://depts.washington.edu/cuwrm/</u>
- Puget Sound Action Team
 <u>http://www.psat.wa.gov/Programs/LID.htm</u>

