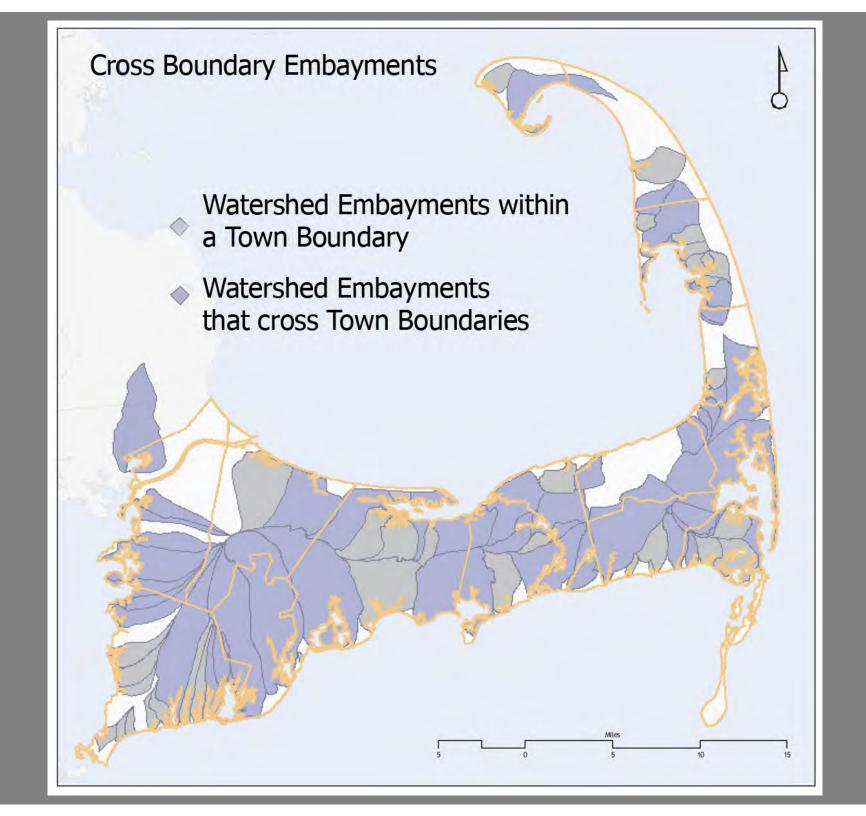


Getting to Know Cape Cod Watersheds

MA Water Infrastructure Finance Commission November 10, 2010

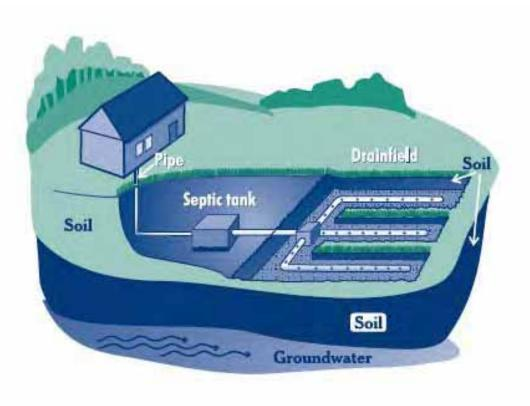






Septic Systems and our Watershed

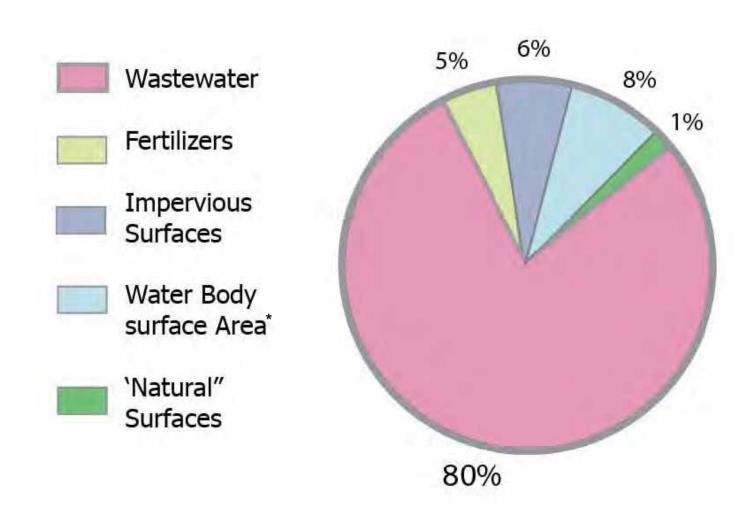


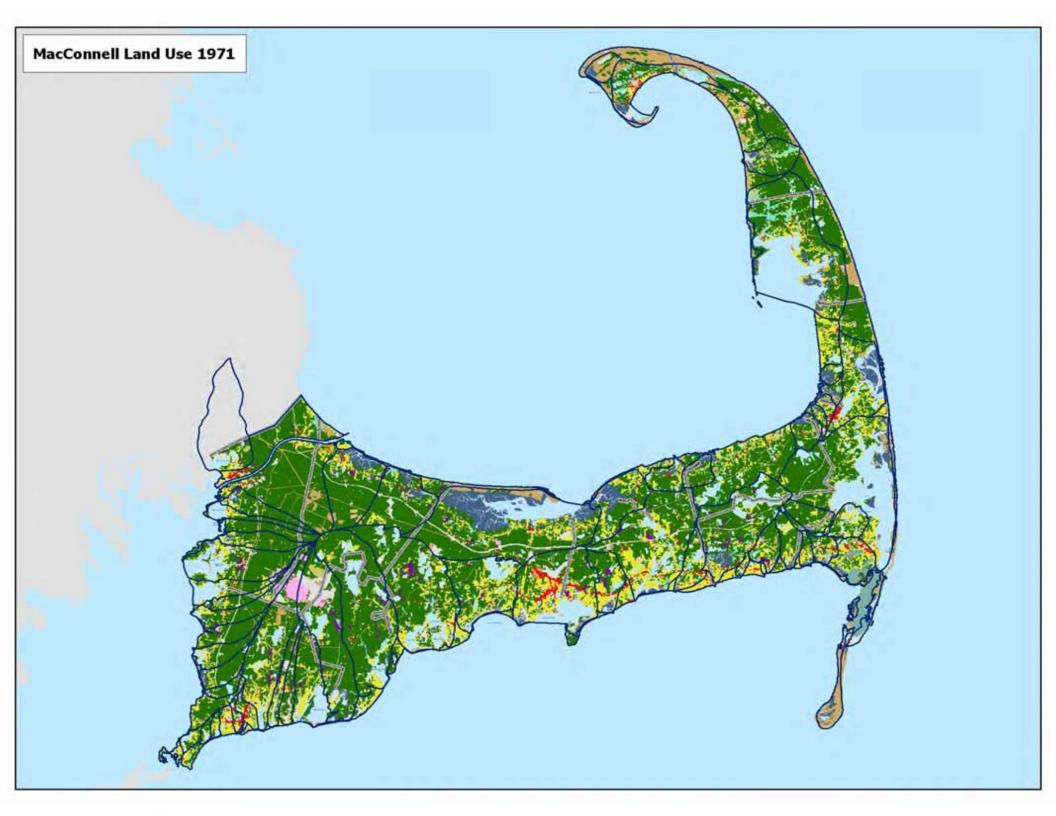


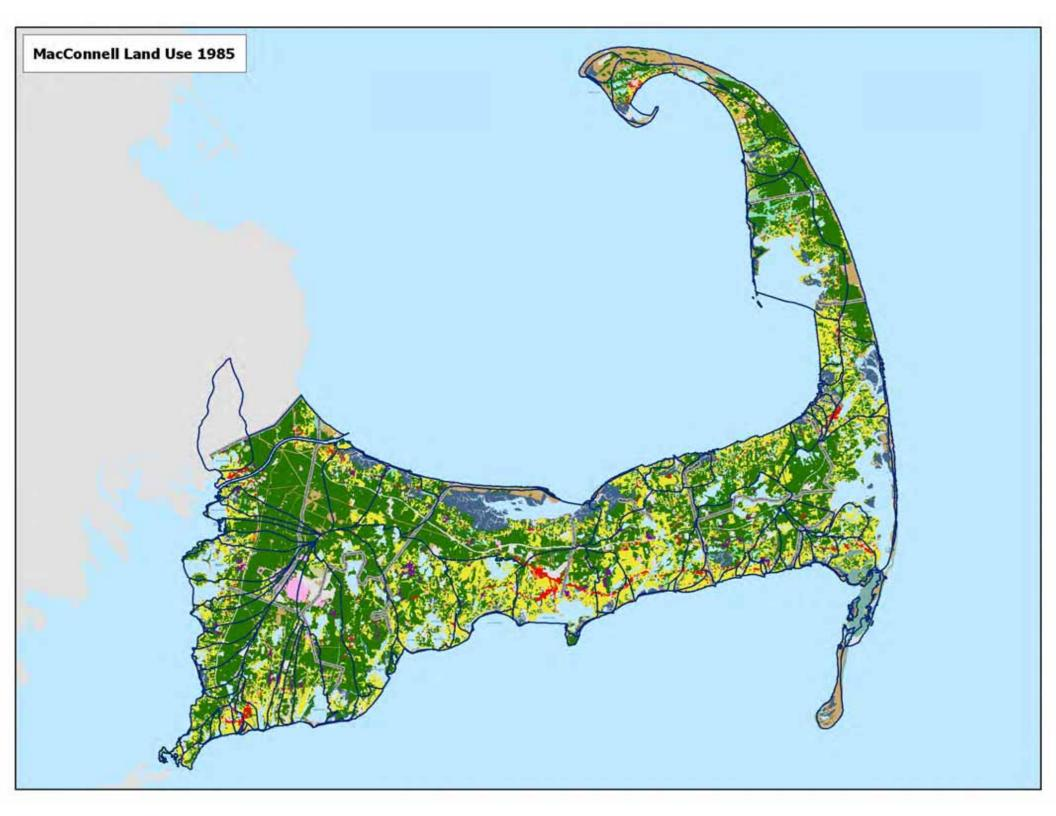
- The septic system of an average three-bedroom home loads 8.5 pounds of nitrogen into the groundwater each year.
- Approximately 85% of the over 156,000 homes on Cape Cod presently use individual Title 5 septic systems.

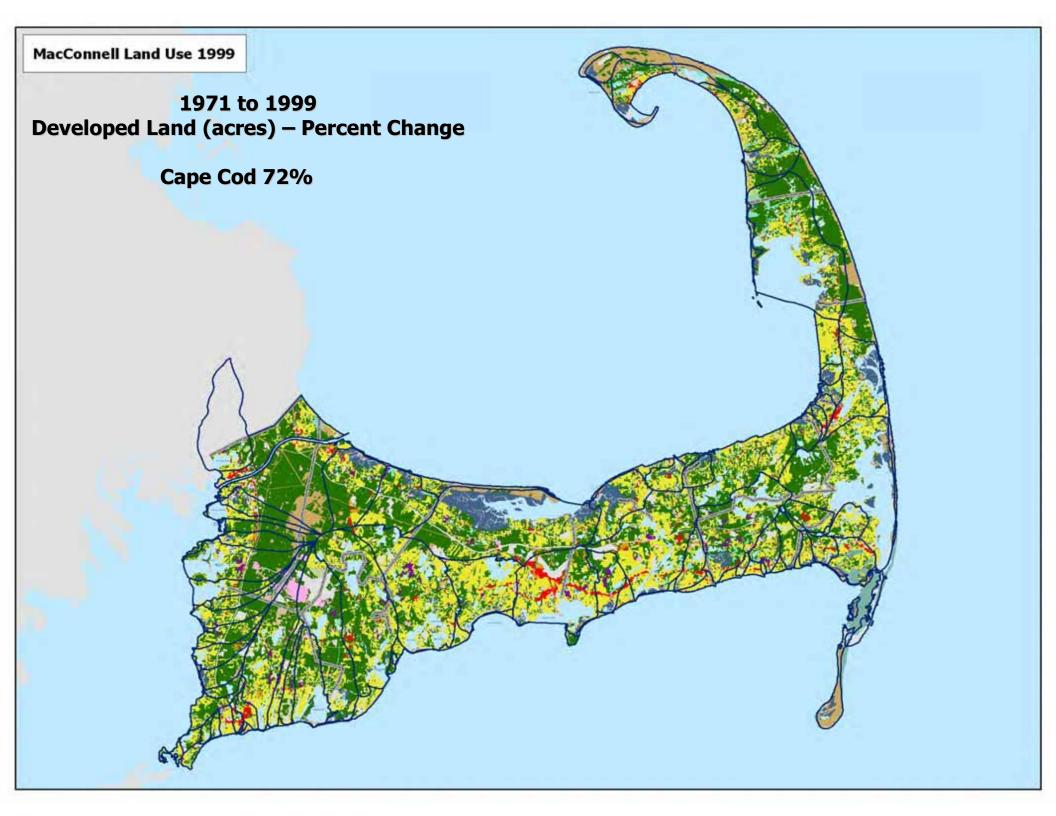
Sources of Nitrogen – Bass River Watershed Example











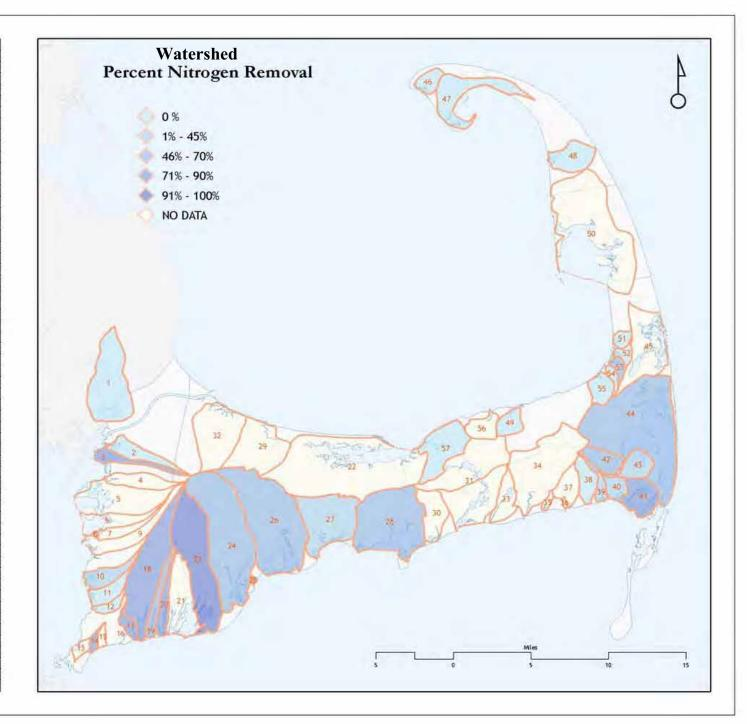
Our Sole Source Aquifer



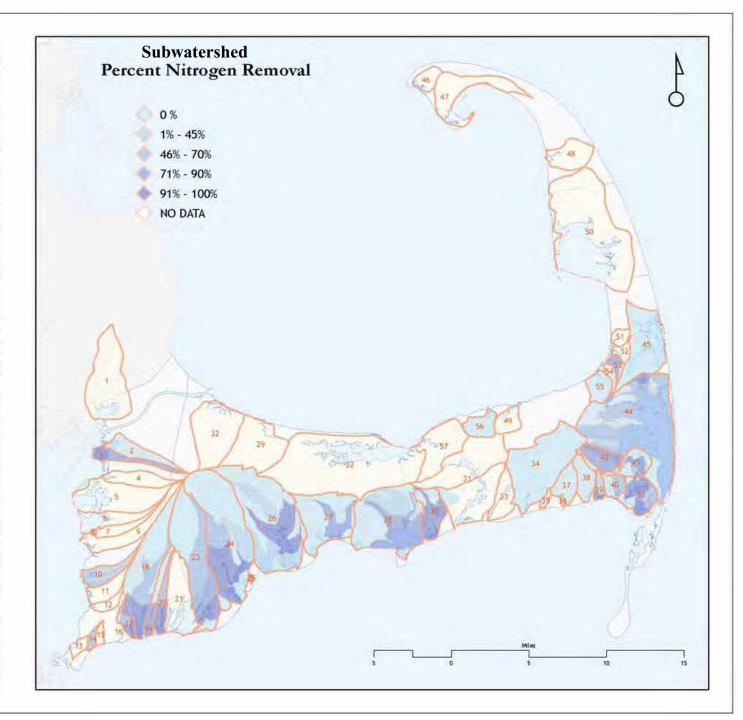


- •Replenished by Precipitation
- Six Separate Lenses
- Sole Source of Drinking Water
- •Watersheds follow groundwater flow

23 25 20 17 41 3 18 14 53 19 42 24 26 44 28 10 43 39 40 27 1 11 12 2 38 46 48 51 52	Waquoit Bay East Rushy Marsh Pond Bournes Pond Little Pond Stage Harbor Great Pond Oyster Pond Rock Harbor Green Pond Muddy Creek Popponesset Bay Three Bays Pleasant Bay Lewis Bay/Halls Creek West Falmouth Harbor Bassing Harbor/Ryders C Taylors Pond/Mill Creek Suffur Springs/Bucks Cr Centerville River Butternilk Bay Great Sippewisset Creek	1000 1000 900 866 855 800 799 777 699 655 651 600 522 500 433 422 400 355 344
20 17 41 3 18 14 53 19 42 24 26 44 42 8 10 43 39 40 27 1 11 12 2 38 46 48 51	Bournes Pond Little Pond Stage Harbor Phinney's Harbor Great Pond Oyster Pond Rock Harbor Green Pond Muddy Creek Popponesset Bay Three Bays Pleasant Bay Lewis Bay/Halls Creek West Falmouth Harbor Bassing Harbor/Ryders C Taylors Pond/Mill Creek Suffur Springs/Bucks Cr Centerville River Buttermilk Bay	90 86 85 80 79 77 77 69 65 61 60 52 50 43 42 40
17 41 3 18 14 53 19 42 24 26 44 28 10 43 39 40 27 1 11 12 2 38 46 48 51	Little Pond Stage Harbor Phinney's Harbor Great Pond Oyster Pond Rock Harbor Green Pond Muddy Creek Popponesset Bay Three Bays Pleasant Bay Lewis Bay/Halls Creek West Falmouth Harbor Bassing Harbor/Ryders C Taylors Pond/Mill Creek Suffur Springs/Bucks Cr Centerville River Buttermilik Bay	86 85 80 79 77 69 65 65 61 60 52 50 43 42 40
41 3 18 14 53 19 42 24 26 44 28 10 43 39 40 27 1 11 12 2 38 46 48 51	Stage Harbor Phinney's Harbor Great Pond Oyster Pond Rock Harbor Green Pond Muddy Creek Popponesset Bay Three Bays Pleasant Bay Lewis Bay/Halls Creek West Falmouth Harbor Bassing Harbor/Ryders C Taylors Pond/Mill Creek Suffur Springs/Bucks Cr Center/file River Buttermilik Bay	85 80 79 77 69 65 65 61 60 52 50 43 42 40
3 18 14 53 19 42 24 26 44 28 10 43 39 40 27 1 11 12 2 38 46 48 51	Phinney's Harbor Great Pond Oyster Pond Rock Harbor Green Pond Muddy Creek Popponesset Bay Three Bays Pleasant Bay Lewis Bay/Halls Creek West Falmouth Harbor Bassing Harbor/Ryders C Taylors Pond/Mill Creek Suffur Springs/Bucks Cr Centerville River Buttermilk Bay	80 79 77 69 65 65 61 60 52 50 43 42 40
18 14 53 19 42 24 26 44 28 10 43 39 40 27 1 11 12 2 38 46 48 51	Great Pond Oyster Pond Rock Harbor Green Pond Muddy Creek Popponesset Bay Three Bays Pleasant Bay Lewis Bay/Halls Creek West Falmouth Harbor Bassing Harbor/Ryders C Taylors Pond/Mill Creek Suffur Springs/Bucks Cr Centerville River Buttermilik Bay	79 77 69 65 65 61 60 52 50 43 42 40
14 53 19 42 24 24 28 10 43 39 40 27 1 11 12 2 38 46 48 51	Oyster Pond Rock Harbor Green Pond Muddy Creek Popponesset Bay Three Bays Pleasant Bay Lewis Bay/Halls Creek West Falmouth Harbor Bassing Harbor/Ryders C Taylors Pond/Mill Creek Suffur Springs/Bucks Cr Centerville River Buttermilik Bay	77 69 65 65 61 60 52 50 43 42 40
53 19 42 24 26 44 28 10 43 39 40 27 1 11 12 2 38 46 48 51	Rock Harbor Green Pond Muddy Creek Popponesset Bay Three Bays Pleasant Bay Lewis Bay/Halls Creek West Falmouth Harbor Bassing Harbor/Ryders C Taylors Pond/Mill Creek Suffur Springs/Bucks Cr Centerville River Buttermilik Bay	69 65 65 61 60 52 50 43 42 40
19 42 24 26 44 28 10 43 39 40 27 1 11 12 2 38 46 48 51	Green Pond Muddy Creek Popponesset Bay Three Bays Pleasant Bay Lewis Bay/Halls Creek West Falmouth Harbor Bassing Harbor/Ryders C Taylors Pond/Mill Creek Suffur Springs/Bucks Cr Center/file River Buttermilik Bay	65 65 61 60 52 50 43 42 40 35
42 24 26 44 28 10 43 39 40 27 1 11 12 2 38 46 48 51	Muddy Creek Popponesset Bay Three Bays Pleasant Bay Lewis Bay/Halls Creek West Falmouth Harbor Bassing Harbor/Ryders C Taylors Pond/Mill Creek Sulfur Springs/Bucks Cr Centerville River Buttermilik Bay	65 61 60 52 50 43 42 40 35
24 26 44 28 10 43 39 40 27 1 11 12 2 38 46 48 51	Popponesset Bay Three Bays Pleasant Bay Lewis Bay/Halls Creek West Falmouth Harbor Bassing Harbor/Ryders C Taylors Pond/Mill Creek Suffur Springs/Bucks Cr Centerville River Buttermilik Bay	61 60 52 50 43 42 40 35
26 44 28 10 43 39 40 27 1 11 12 2 38 46 48 51	Three Bays Pleasant Bay Lewis Bay/Halls Creek West Falmouth Harbor Bassing Harbor/Ryders C Taylors Pond/Mill Creek Suffur Springs/Bucks Cr Centerville River Buttermilik Bay	60 52 50 43 42 40 35
44 28 10 43 39 40 27 1 11 12 2 38 46 48 51	Pleasant Bay Lewis Bay/Halis Creek West Falmouth Harbor Bassing Harbor/Ryders C Taylors Pond/Mill Creek Suffur Springs/Bucks Cr Centerville River Buttermilik Bay	52 50 43 42 40 35
28 10 43 39 40 27 1 11 12 2 38 46 48 51	Lewis Bay/Halls Creek West Falmouth Harbor Bassing Harbor/Ryders C Taylors Pond/Mill Creek Sulfur Springs/Bucks Cr Center/file River Buttermilik Bay	50 43 42 40 35
10 43 39 40 27 1 11 12 2 38 46 48 51	West Falmouth Harbor Bassing Harbor/Ryders C Taylors Pond/Mill Creek Sulfur Springs/Bucks Cr Centerville River Buttermilk Bay	43 42 40 35
43 39 40 27 1 11 12 2 38 46 48 51	Bassing Harbor/Ryders C Taylors Pond/Mill Creek Sulfur Springs/Bucks Cr Centerville River Buttermilk Bay	42 40 35
39 40 27 1 11 12 2 38 46 48 51	Taylors Pond/Mill Creek Sulfur Springs/Bucks Cr Center/ille River Buttermilk Bay	40 35
40 27 1 11 12 2 38 46 48 51	Taylors Pond/Mill Creek Sulfur Springs/Bucks Cr Center/ille River Buttermilk Bay	35
27 1 11 12 2 38 46 48 51	Sulfur Springs/Bucks Cr Centerville River Buttermilk Bay	
27 1 11 12 2 38 46 48 51	Centerville River Buttermijk Bay	
1 11 12 2 38 46 48 51	Buttermilk Bay	
11 12 2 38 46 48 51	71 Y 2 Y 2 Y 2 Y 2 Y 2 Y 2 Y 2 Y 2 Y 2 Y	0
12 2 38 46 48 51		0
2 38 46 48 51	Little Sippewisset Cree	0
38 46 48 51	Eel Pond/Back River	0
46 48 51	Red River	0
48 51	Hatches Harbor	0
51	Pamet River	0
	Herring River (Eastham)	0
	Boat Meadow River	0
54	Little Namskaket Creek	0
55	Namskaket Creek	0
57		0
49	Chase Garden Creek Quivett Creek	0
47	The state of the s	
13	Provincetown Harbor	0
	Quissett Harbor	ND
15	Salt Pond	ND
21	Waquoit Bay West	ND
30	Parkers River	ND
31	Bass River (Upper & Low	ND
33	Swan Pond River	ND
34	Herring River	ND
35	Allen Harbor	ND
36	Wychmere Harbor	ND
37	Saquatucket Harbor	ND
4	Pocasset River	ND
45	Town Cove/Nauset Marsh	ND
5	Pocasset Harbor	ND
50	Wellfleet Harbor	ND
56	Sesuit Harbor	ND
22	Barnstable Harbor	ND
29	Scorton Harbor	ND
6	Megansett Harbor	ND
32	Sandwich Harbor	ND
7	Rands Canal	ND
8	Fiddlers Cove	ND
9	Wild Harbor	ND
16		ND



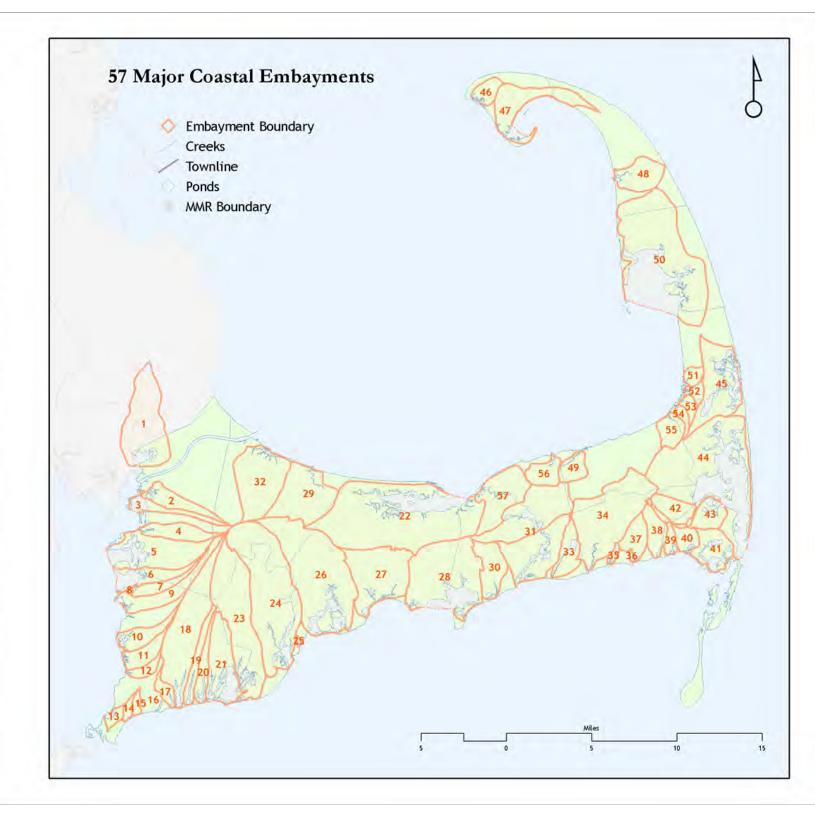
MAP ID	Major Embayment	% TMI
23	Waquoit Bay East	100
25	Rushy Marsh Pond	100
20	Bournes Pond	90
17	Little Pand	86
41	Stage Harbor	85
3	Phinney's Harbor	80
18	Great Pond	79
14	Oyster Pond	77
53	Rock Harbor	69
19	Green Pond	65
42	Muddy Creek	65
24	Popponesset Bay	61
26	Three Bays	60
44	Pleasant Bay	52
28	Lewis Bay/Halls Creek	50
10	West Falmouth Harbor	43
43	Bassing Harbor/Ryders C	42
39	Taylors Pond/Mill Creek	40
40	Sulfur Springs/Bucks Cr	35
27	Centerville River	34
1	Buttermilk Bay	0
11	Great Sippewisset Creek	0
12	Little Sippewisset Cree	0
2	Eel Pond/Back River	0
38	Red River	0
46	Hatches Harbor	0
48	Pamet River	0
51	Herring River (Eastham)	0
52	Boat Meadow River	0
54	Little Namskaket Creek	0
55	Namskaket Creek	0
57		0
49	Chase Garden Creek Quivett Creek	0
47		0
	Provincetown Harbor	
13	Quissett Harbor	ND
15	Salt Pond	ND
21	Waquolt Bay West	ND
30	Parkers River	ND
31	Bass River (Upper & Low	ND
33	Swan Pond River	ND
34	Herring River	ND
35	Allen Harbor	ND
36	Wychmere Harbor	ND
37	Saquatucket Harbor	ND
4	Pocasset River	ND
45	Town Cove/Nauset Marsh	ND
5	Pocasset Harbor	ND
50	Wellfleet Harbor	ND
56	Sesuit Harbor	ND
22	Barnstable Harbor	ND
29	Scorton Harbor	ND
6	Megansett Harbor	ND
32	Sandwich Harbor	ND
7	Rands Canal	ND
8	Fiddlers Cove	ND
9	Wild Harbor	ND
21	Falmouth Harbor	ND

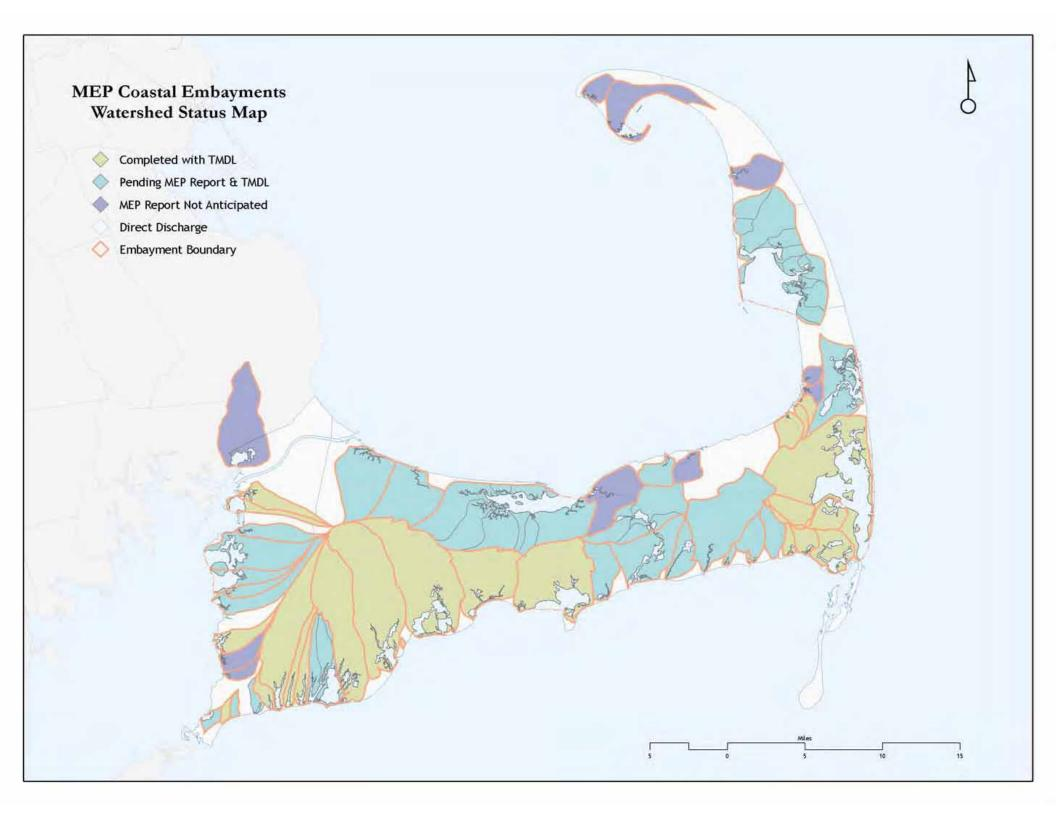


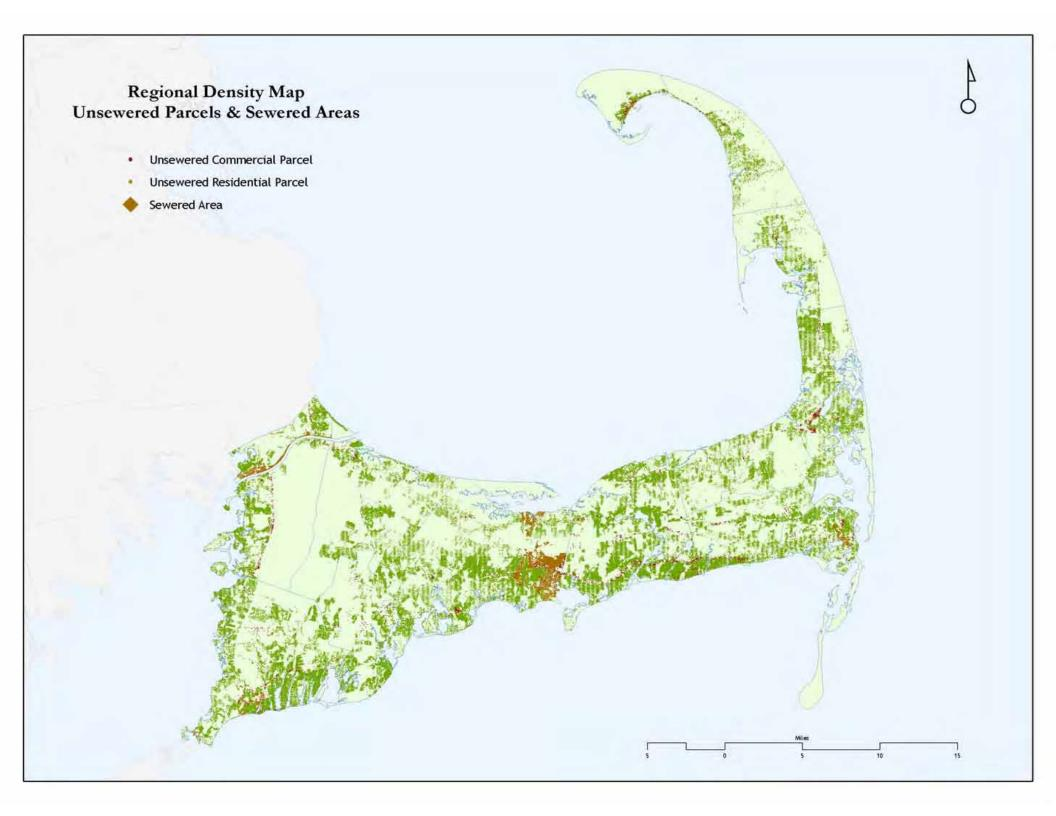


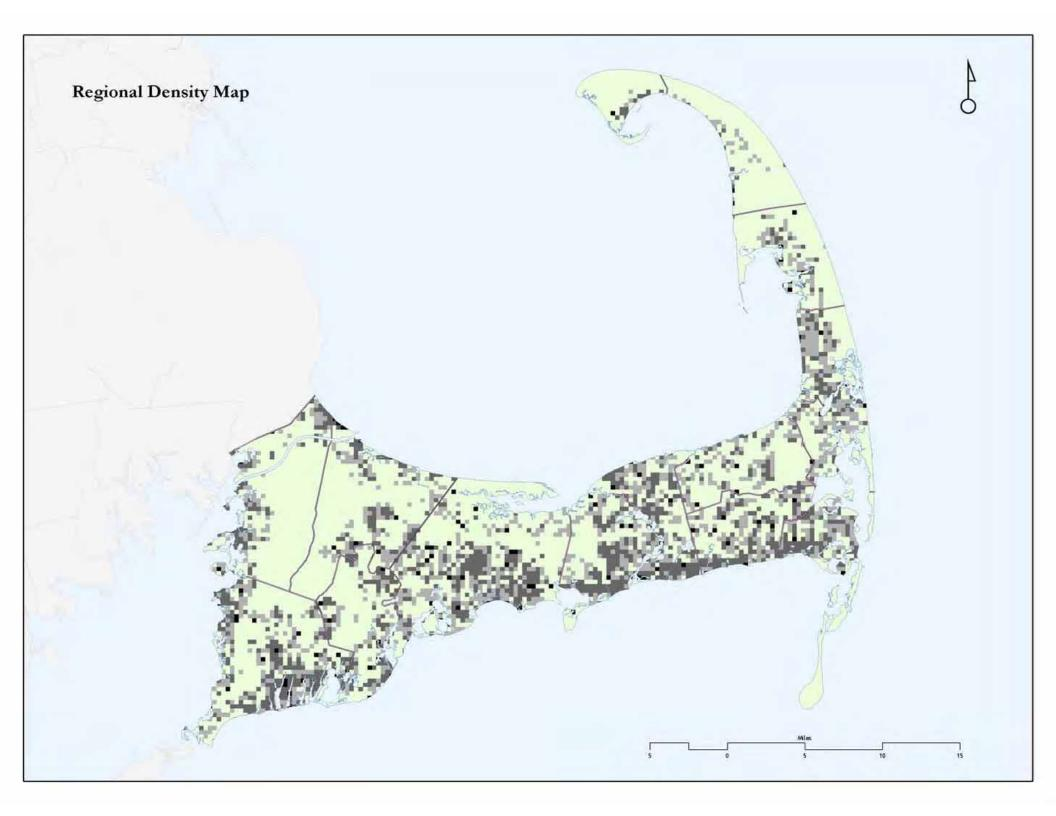


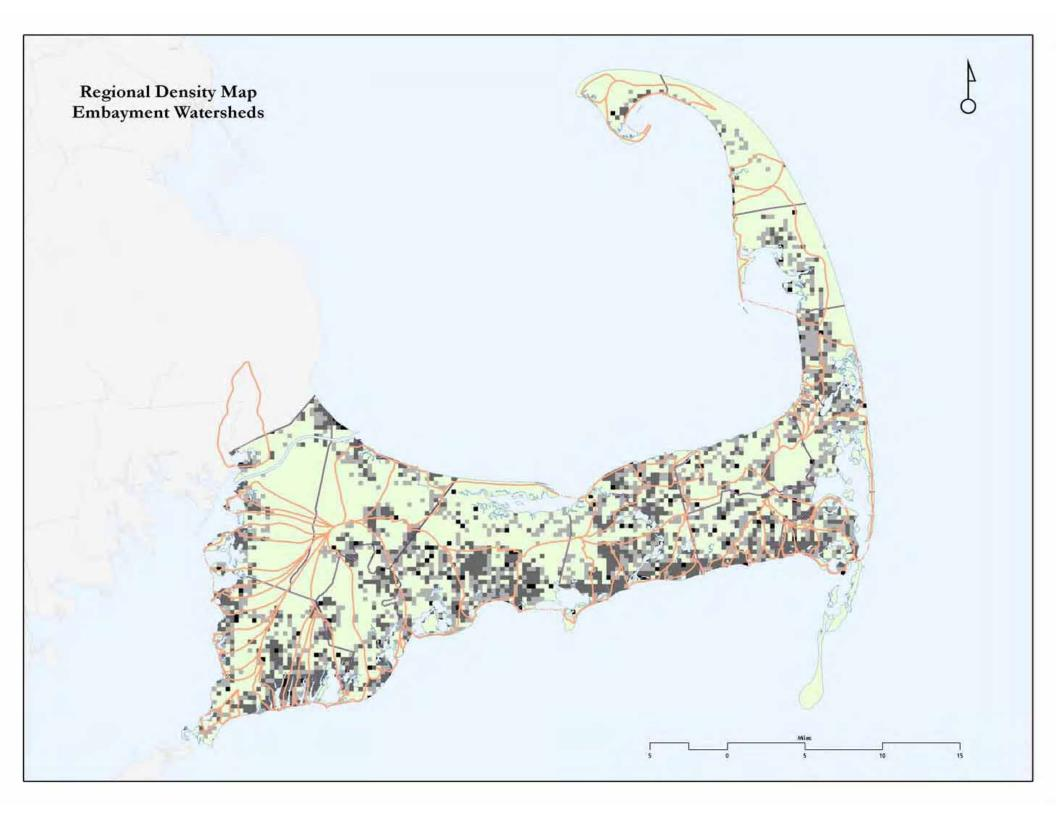
WAP_ID	Major Embayment Buttermilk Bay
2	Eel Pond/Back River
3	Phinney's Harbor
4	Pocasset River
5	Pocasset Harbor
	Megansett Harbor
6	*
7	Rands Canal
8	Fiddlers Cove
9	Wild Harbor
10	West Falmouth Harbor
11	Great Sippewisset Creek
12	Little Sippewisset Creek
13	Quissett Harbor
14	Oyster Pond
15	Salt Pond
16	Falmouth Harbor
17	Little Pond
18	Great Pond
19	Green Pond
20	Bournes Pond
21	Waquoit Bay West
22	Barnstable Harbor
23	Waquoit Bay East
24	Popponesset Bay
25	Rushy Marsh Pond
26	Three Bays
27	Centerville River
28	Lewis Bay/Halls Creek
29	Scorton Harbor
30	Parkers River
31	Bass River (Upper & Lower)
32	Sandwich Harbor
33	Swan Pond River
	- 1
34	Herring River
	Allen Harbor
36	Wychmere Harbor
37	Saquatucket Harbor
38	Red River
39	Taylors Pond/Mill Creek
40	Sulfur Springs/Bucks Creek
41	Stage Harbor
42	Muddy Creek
43	Bassing Harbor/Ryders Cove
44	Pleasant Bay
45	Town Cove/Nauset Marsh
46	Hatches Harbor
47	Provincetown Harbor
48	Pamet River
49	Quivett Creek
50	Wellfleet Harbor
51	Herring River (Eastham)
52	Boat Meadow River
53	
	Rock Harbor
54	Little Namskaket Creek
55	Namskaket Creek
56	Sesuit Harbor
57	Chase Garden Creek











Cape Cod Regional Wastewater Management Plan (RWMP)



Objective Restore degraded water bodies through regional nutrient management policy promoting appropriate infrastructure and growth management mechanisms while protecting taxpayers from unnecessary costs.



Goal Policy Integrating:

- Environment
- Affordability
- Infrastructure
- Growth Management

Strategies and Measures



STRATEGY & MEASURES

ENVIRONMENT	Strategy: Science Based Nutrient Management Program Measure: Complete CWMP's
AFFORDABILITY	Strategy: Maximize SRF and other funds Measure: Towns obtain SRF & 0% SRF loans
INFRASTRUCTURE	Strategy: Limit infrastructure to limit cost & unintended growth Measure: MOA's for shared systems
GROWTH MANAGEMENT	Strategy: Limit development where Title 5 would have limited or prohibited it. Measure: Towns adopt flow neutral regulations.





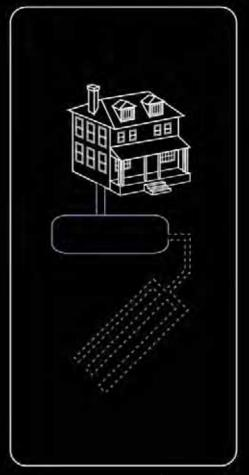




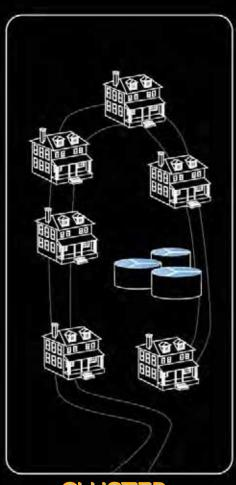
- Zero % State
 Revolving Fund (SRF)
 Construction Loans for
 identified
 'Flow-Neutral'
 Communities
- Inform CCC DRI review of CWMPs and development of Technical Bulletin

A Mix of Systems is Appropriate

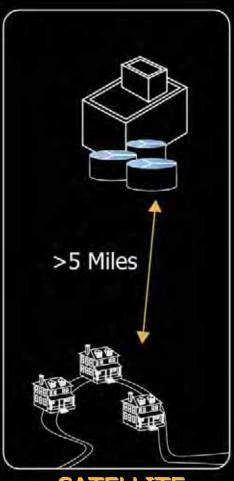




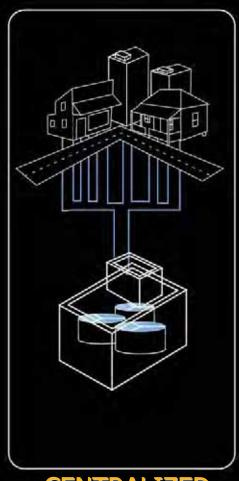




CLUSTER



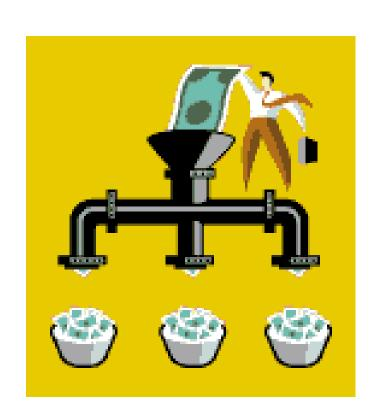
SATELLITE



CENTRALIZED

Region-wide Cost Estimates for Wastewater Treatment

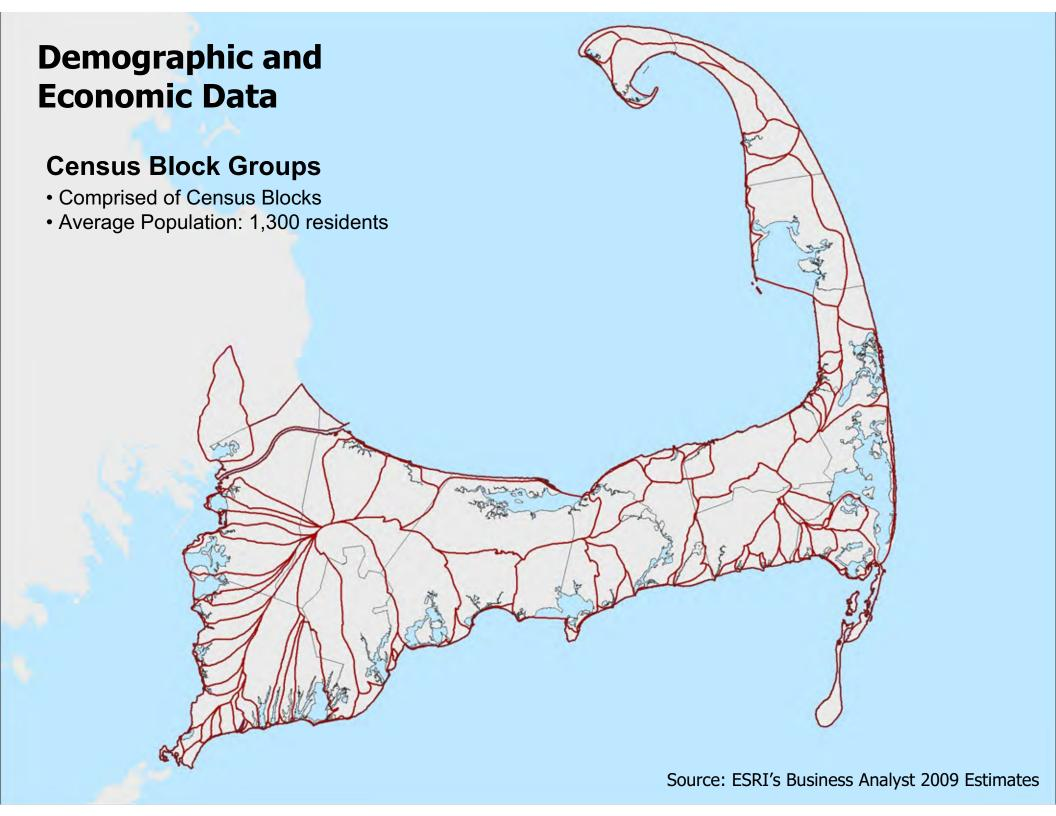


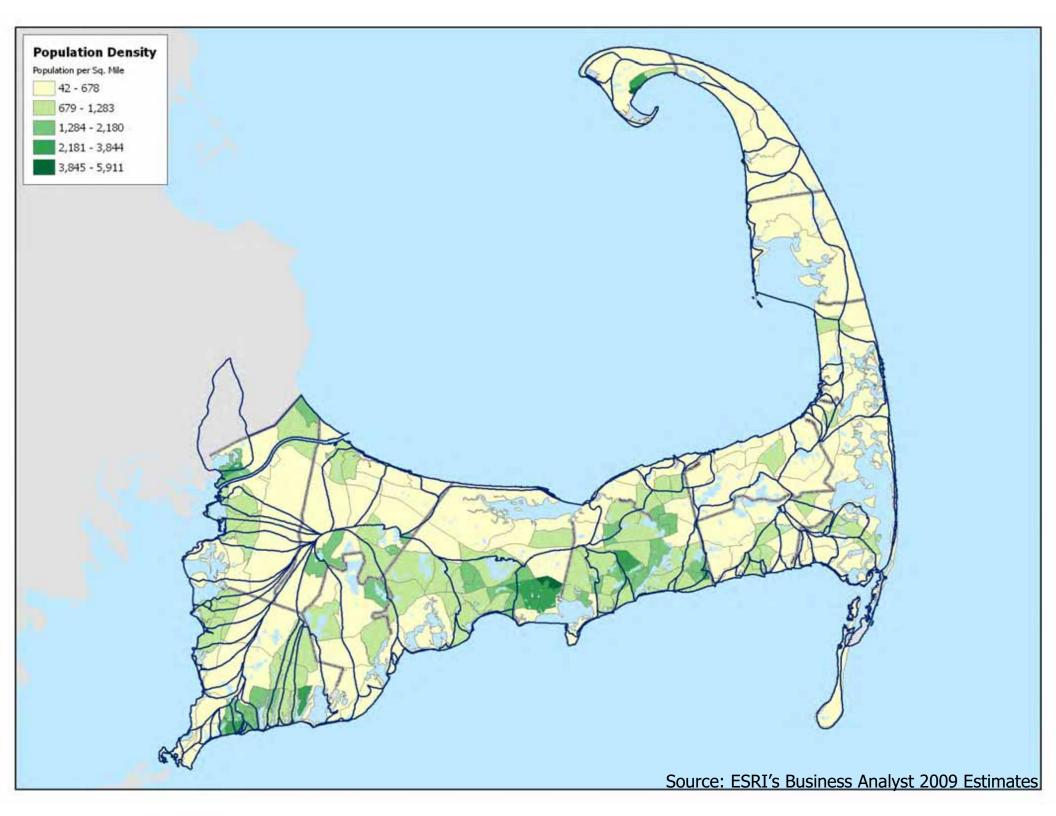


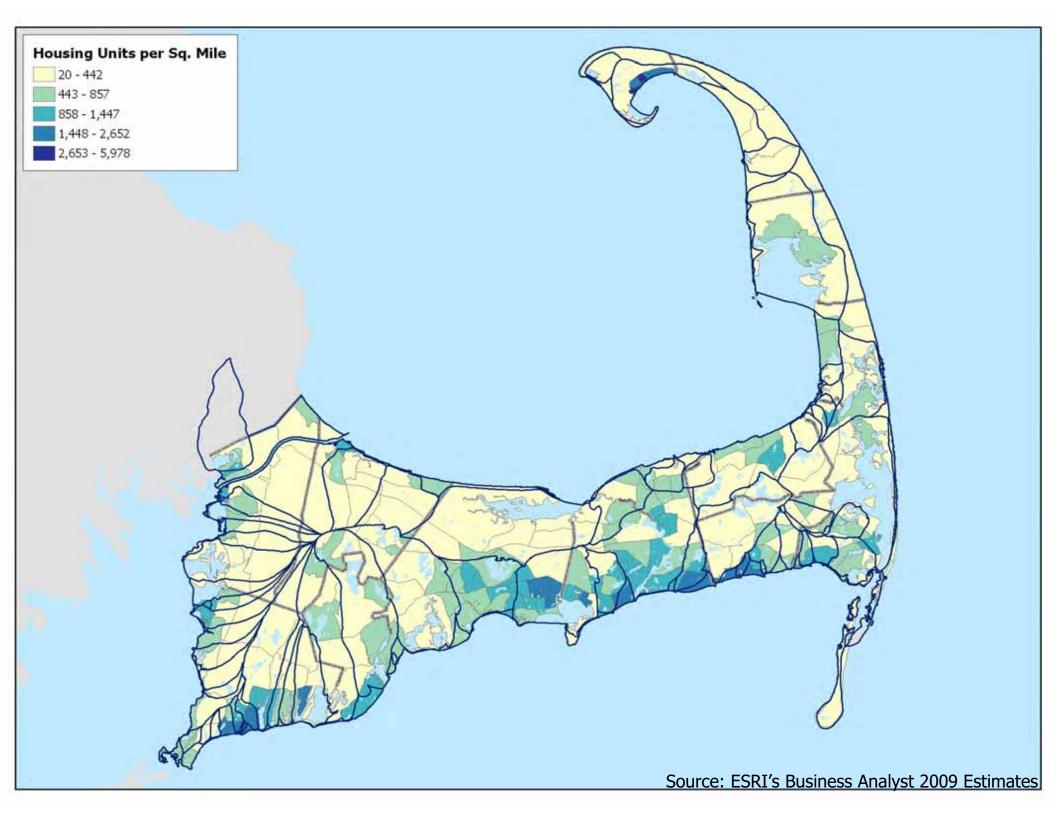
- •If we sewer the entire Cape today:
- \$8 billion
- •Estimates of 25% sewer:
- \$3 billion
- •Buildout conditions:
- \$2-4 billion

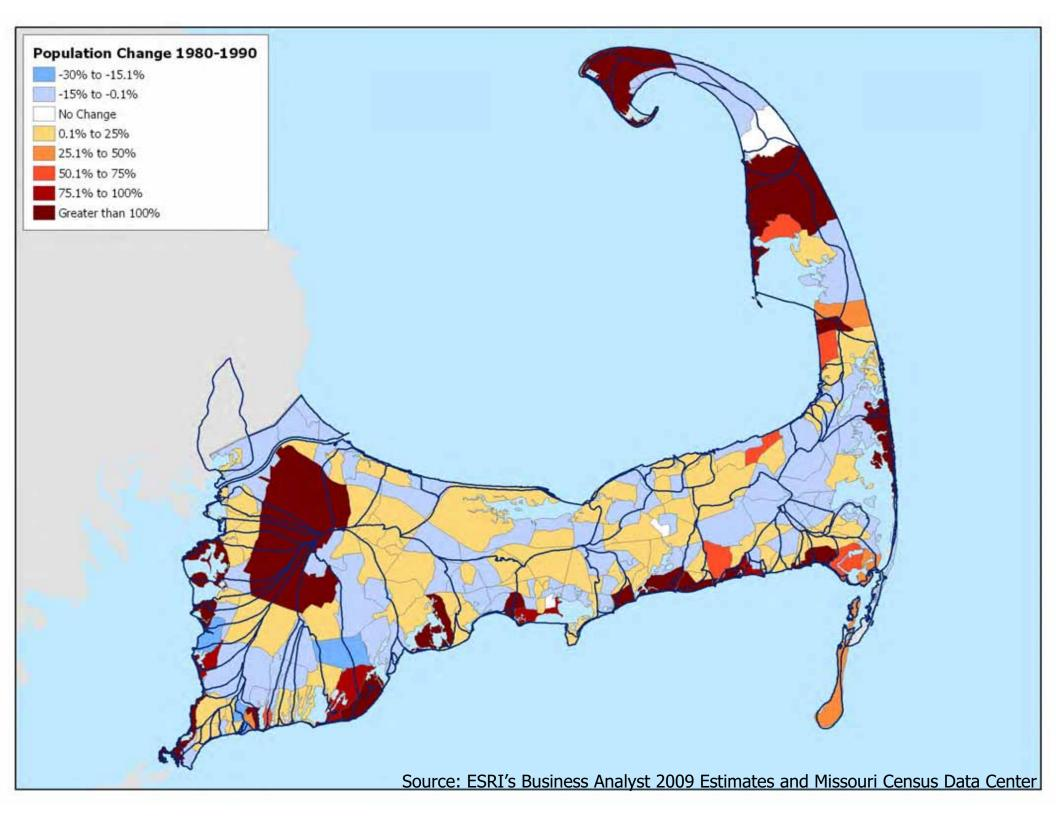
GIS Demographics Slides

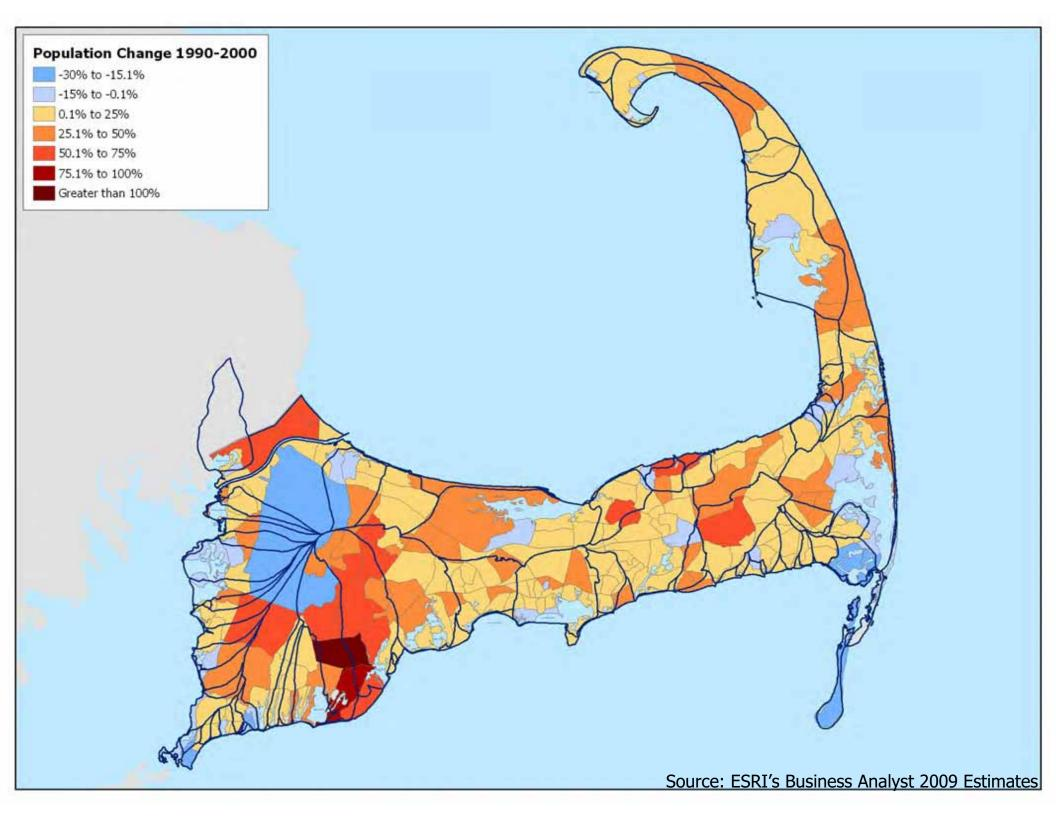


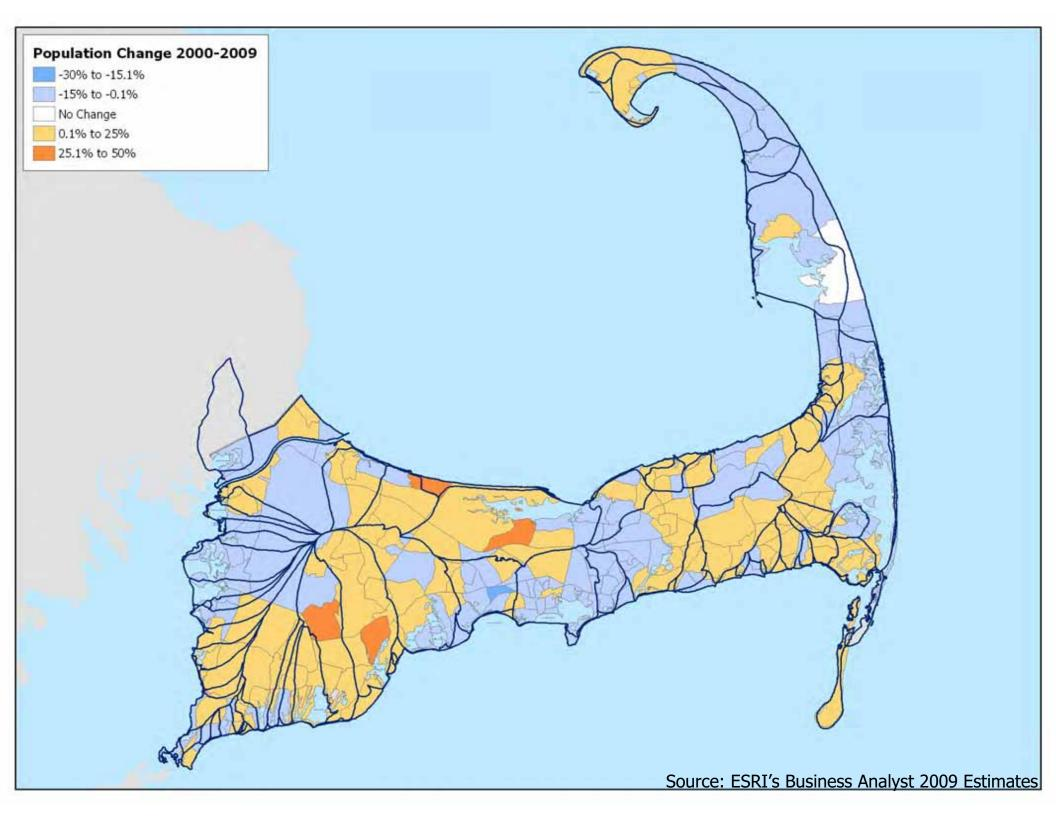


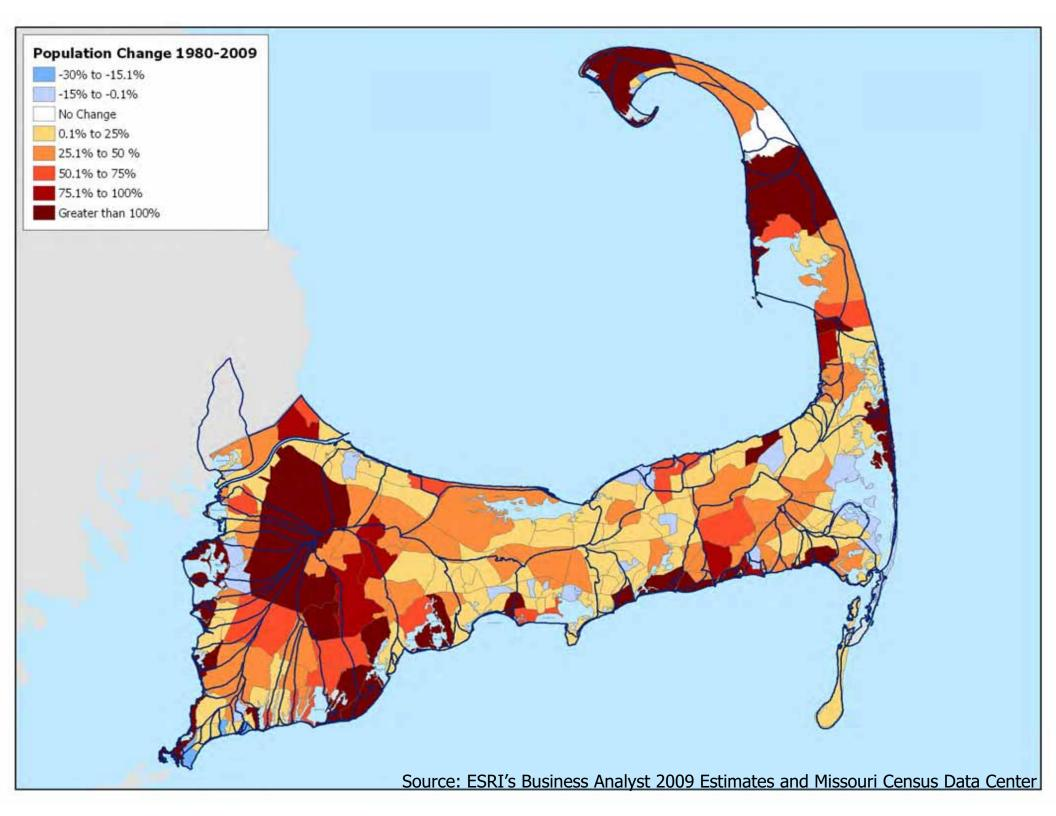


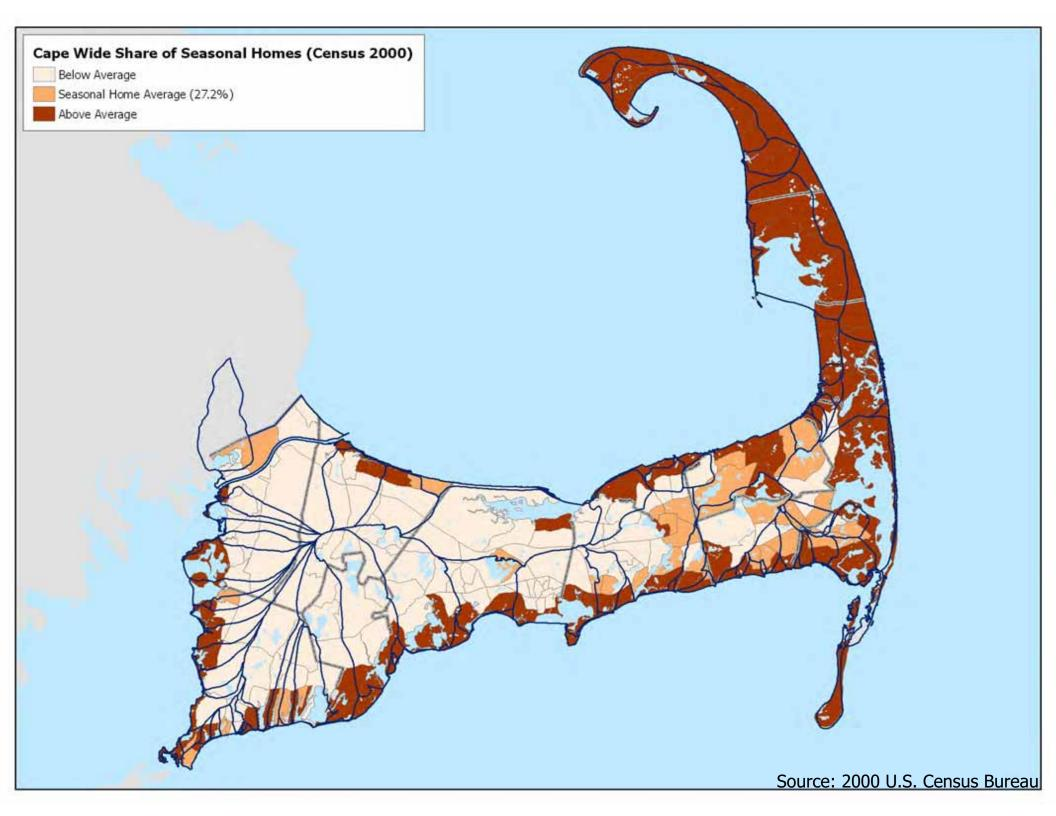


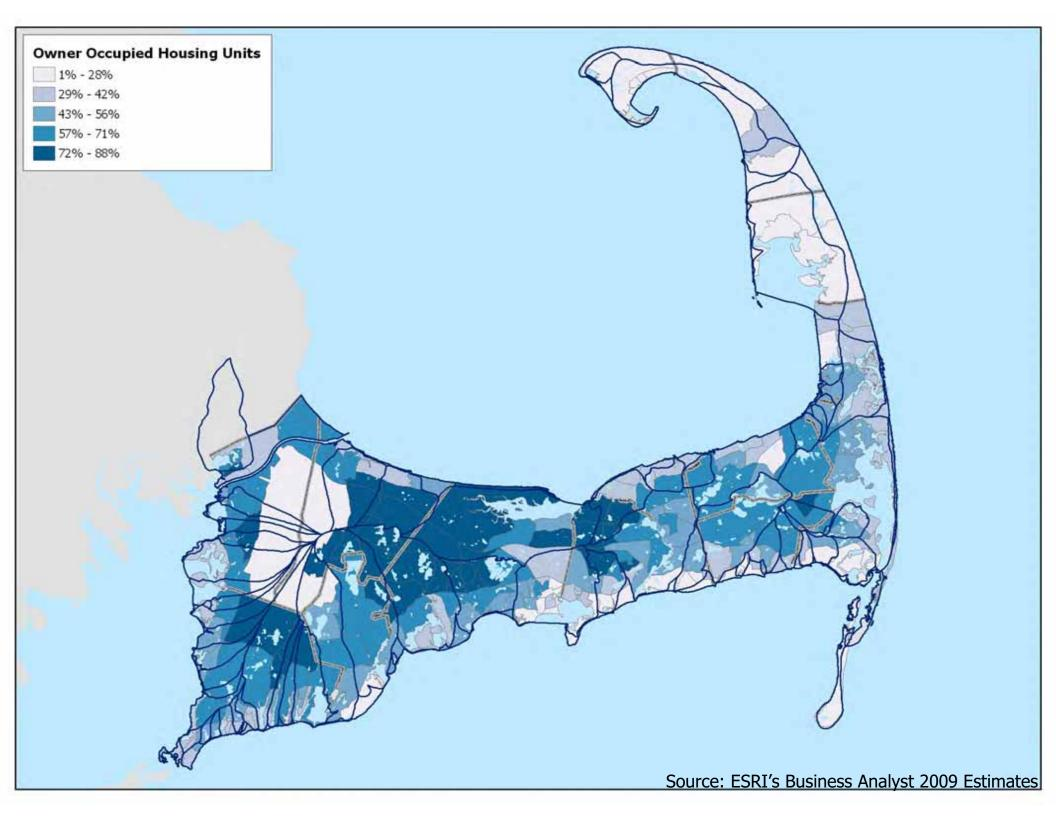


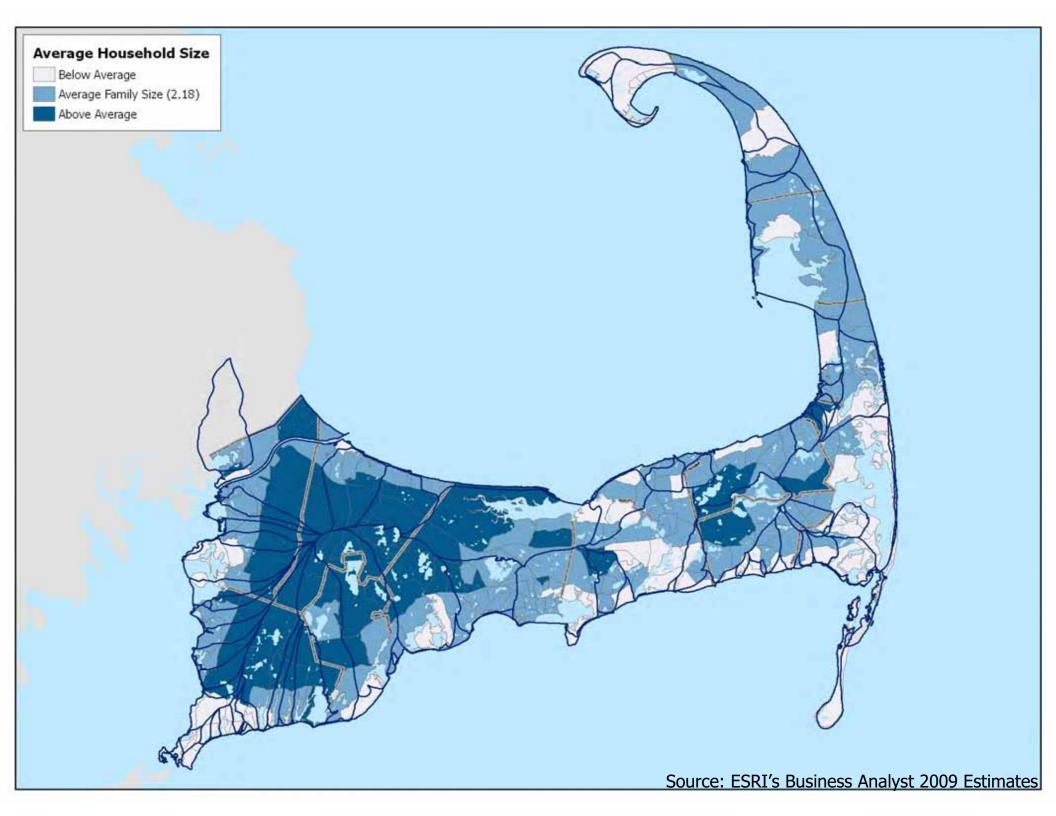


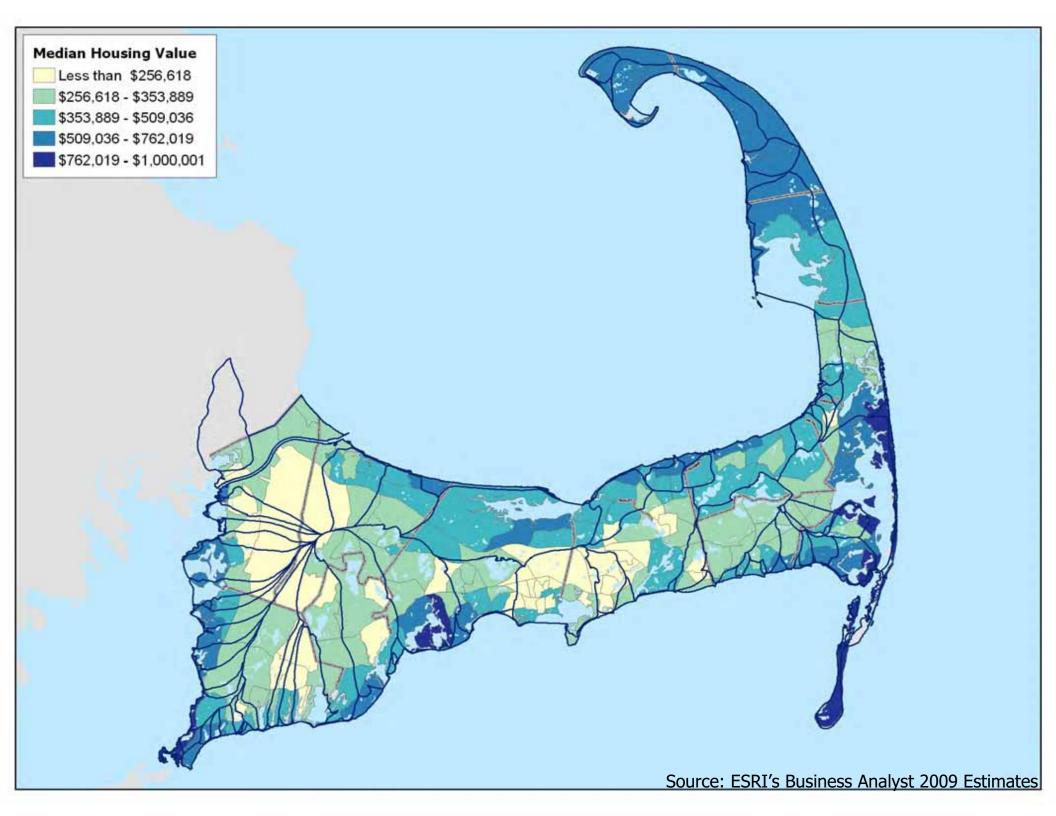


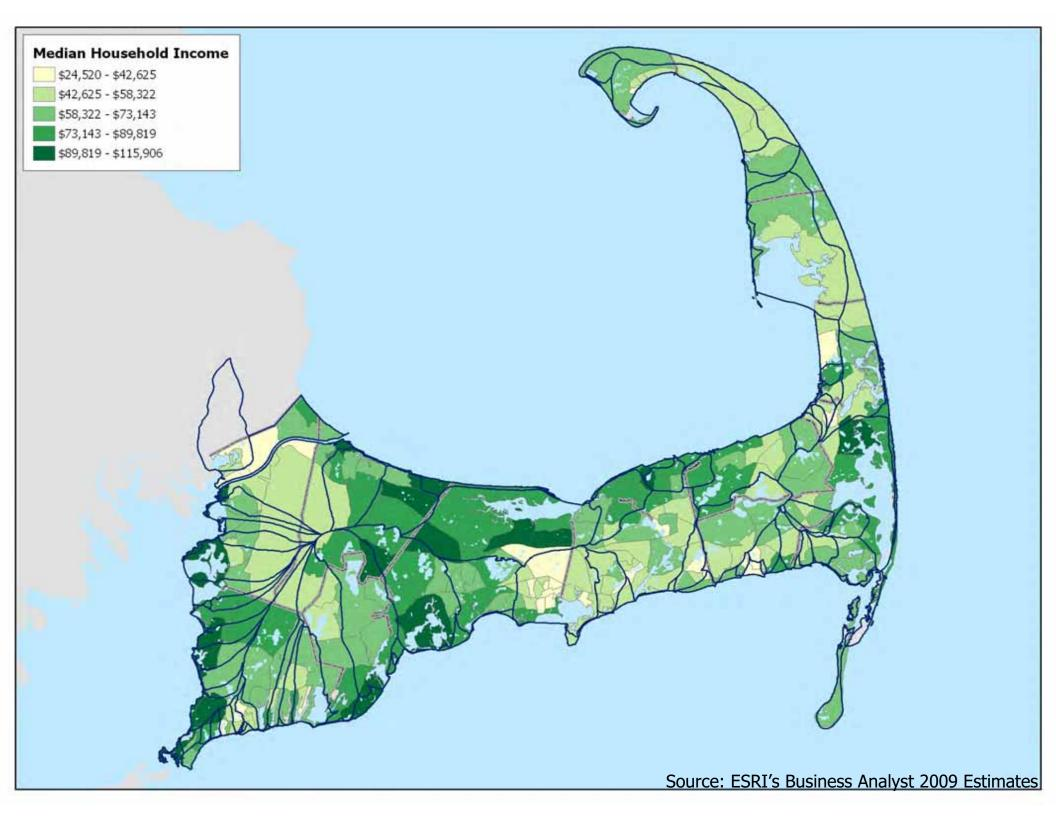


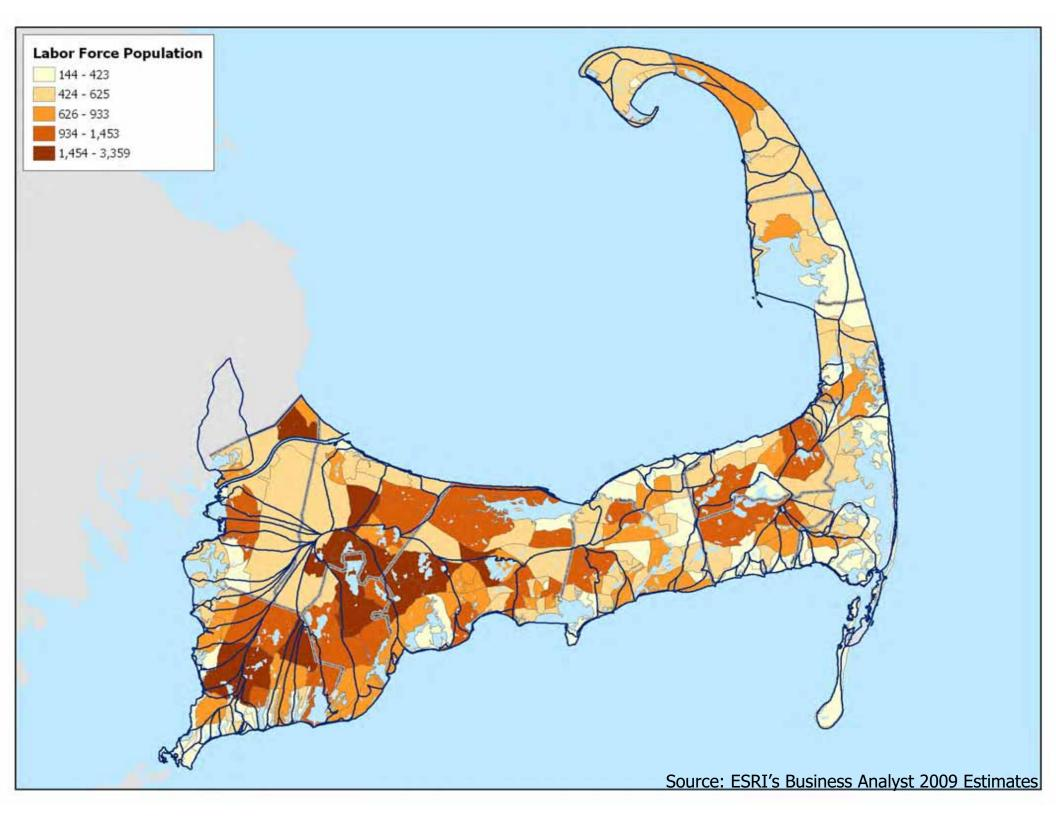


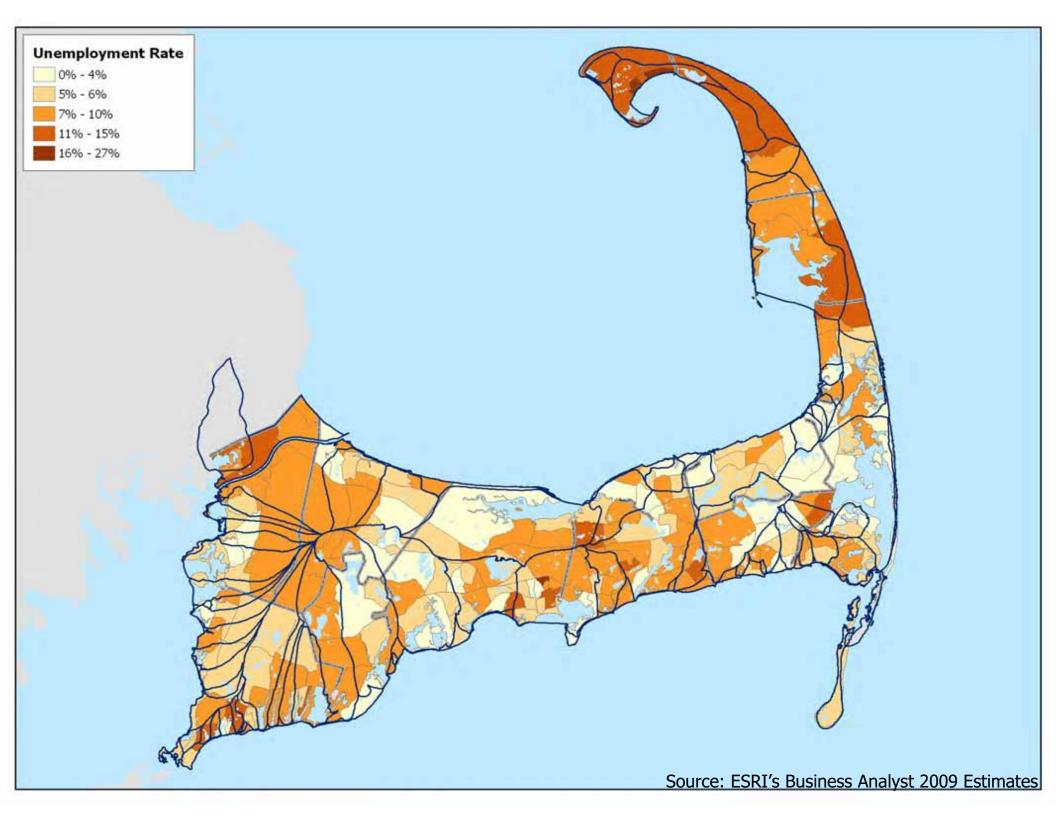


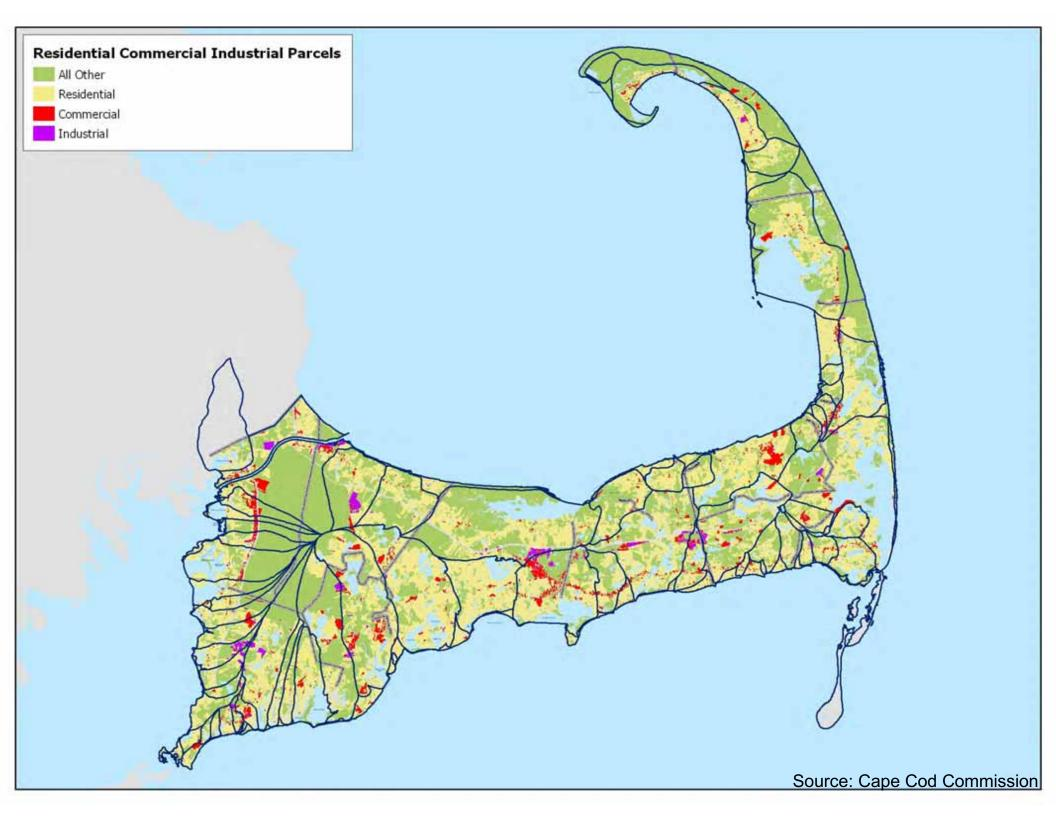


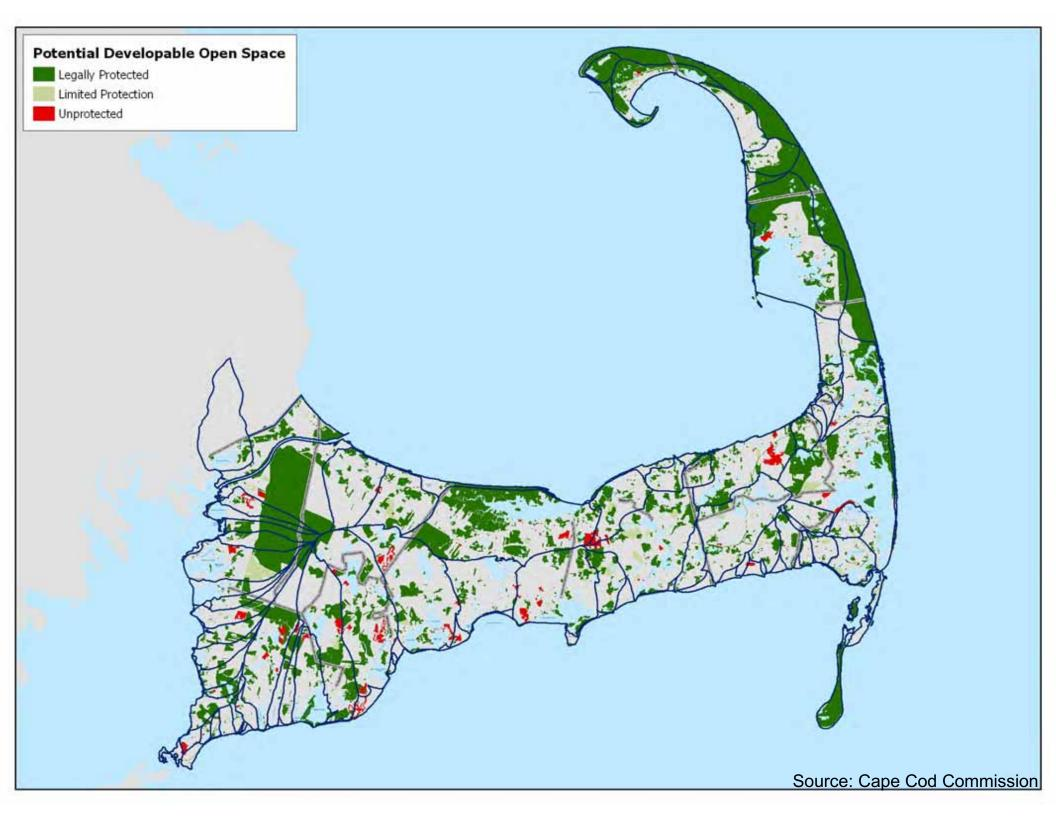





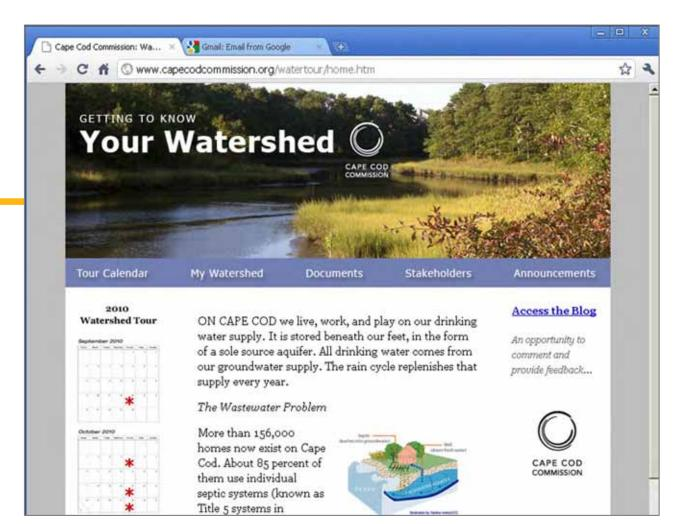














Sign up for updates and stay informed:

www.capecodcommission.org/watertour or email: watershed@capecodcommission.org







Become a fan and stay informed: Cape Cod Watershed Tour

Status of Local Wastewater Planning Summer 2010

	Barris	acia soci	Ca See	Kei Ja	State of the state		State Late	rainer Hate	it was	a de la company	The Second	Sac Sac	MILE /	C Night	The Late of the la
Comprehensive Wastewater Management Plan (CWMP) (start date)		Jun-09		Jun-09			2007*		Jun-09				N		Jun-09
Joint MEPA/DRI	N	N	N	γ	N	N	Y	N	γ	γ	Υ			N	γ
Needs Assessment		Apr-07	Nov-10		Sep-05	Mar-09	Dec-07	underway	Nov-07	Jan-07		underway	1	underway	Jul-05
Technology Assessment							Dec-07		Feb-08	Oct-07					
Iternatives Screening									underway	Jan-08					
Alternative Selection Preferred Plan										May-08					
Draft EIR/DRI								3		Apr-09	I and				Oct-10
Final EIR/DRI	7			Oct-09		- 9	7				Mar-01		т		

Wastewater Facility Plan (start date)	Jun-09	Tied to Wareham	N	Jun-09	N	N	Jun-89	И	N	Tri town (septage only)	Jun-09	Serves MMR	N	N	Septage only
Facility Plan Upgrade (start date)	Jun-09			N			Jun-09				Jun-09				
Joint MEPA/DRI	γ			γ			γ				Υ				
Needs Assessment				EA	- (6				-			- 1		
Technology Assessment															
Alternatives Screening									e = =						
Alternative Selection Preferred Plan															
Draft EIR/DRI															
Final EIR/DRI	Sep-07			Oct-09			May-01		-		Mar-01	= = 1			