## BOUCHARD B120 RELEASE SHORELINE SEGMENT SUMMARY



5 Lan Drive, Suite 200 Westford, Massachusetts 01886 Tel. (978) 692-1114 Fax (978) 692-1115

GeoInsight Project Number 3871-002

SEGMENT IDENTIFICATION: W1B-31

SEGMENT NAME: Great Hill Point

SEGMENT LOCATION: Marion, Massachusetts (Map attached)

MAXIMUM DEGREE OF INITIAL OILING: Moderate (Oiling Score: 3.00)

SEGMENT INSPECTION STATUS: Passed IRAC inspection on 07/23/2003.

### **SITE-SPECIFIC INFORMATION**

#### PHYSICAL CHARACTERISTICS:

## Primary Shoreline Type/ Geology:

• 1C: Mixed sand and gravel, gravel (pebble to boulder), and rip rap groins (jetties).

## Secondary Shoreline Type/ Geology:

- 1B: Less utilized semi-public and private sand beaches; and
- 1F: Salt marshes.

### Hydrogeology:

• Weweantic River is located to the northwest, Wings Cove to the south, and Buzzards Bay to the southeast. The southern edge of the segment is saltwater wetlands.

### Bedrock Geology:

 Bedrock underlying this segment is identified as undivided granite, gneiss, and schist (Zen, 1983).

### ENVIRONMENTAL SENSITIVE RECEPTORS (Identified within 500 feet of segment):

Aquifer: None at segment.

Protected Open Space: None at segment.

<u>Public Ground Water Supply Wells</u>: None at segment. <u>Public Surface Water Supply Wells</u>: None at segment.

Areas of Critical Environmental Concern (ACEC): None at segment.

<u>Vernal Pools:</u> None at segment.

<u>Priority Habitats of Rare Species</u>: Adjacent to segment: Buzzards Bay aquatic environment. <u>Estimated Habitats of Rare Wildlife</u>: Adjacent to segment: Buzzards Bay aquatic environment.

Floodplains: At segment: 100-year floodplain.

# HUMAN SENSITIVE RECEPTORS (Identified within 500 feet of segment):

<u>Segment Use</u>: Private and semi-public beaches and marsh. Residential dwellings are located within 500 feet of the segment. A portion of the segment is accessible via roadway.

Frequency of Use: Seasonal and year round residential use.

## **SUMMARY OF INSPECTION ACTIVITIES**

#### WRF INSPECTIONS

(Wildlife Field Reconnaissance- Shoreline or On-Water Observations; Bird Transect Study.)

WRF inspections pertaining to this segment were not conducted.

### NRDA FIELD ACTIVITIES SUMMARY

(Natural Resource Damage Assessment)

Note: Includes Shoreline Cleanup Assessment Team (SCAT) inspections and activities. SCAT forms were completed by field inspection teams working under the direction of Unified Command.

DATE	SUMMARY OF INFORMATION RECORDED BY INSPECTION TEAM
05/16/2003	Some oiling, including tarballs, oiled debris, and oiled wrack, that covered less than 1% of the
	segment was observed on gravel, rip rap beach, and rocks near Great Hill Point. Additional
	cleanup activities were warranted.

#### **IRAC INSPECTIONS**

(Unified Command Immediate Response Action Completion inspections and activities.)

DATE	SUMMARY OF INFORMATION RECORDED BY INSPECTION TEAM	
07/23/2003	Segment meets IRAC criteria endpoints.	

#### MCP FIELD ACTIVITIES SUMMARY

(Massachusetts Contingency Plan inspections and activities under the direction of the Licensed Site Professional-of-Record.)

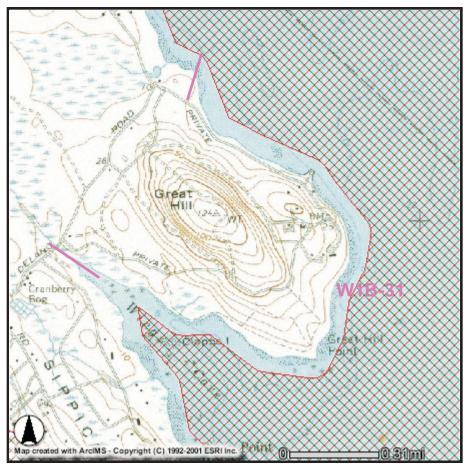
MCP inspections pertaining to this segment were not conducted. GeoInsight did not receive IRA citizen calls pertaining to this segment.



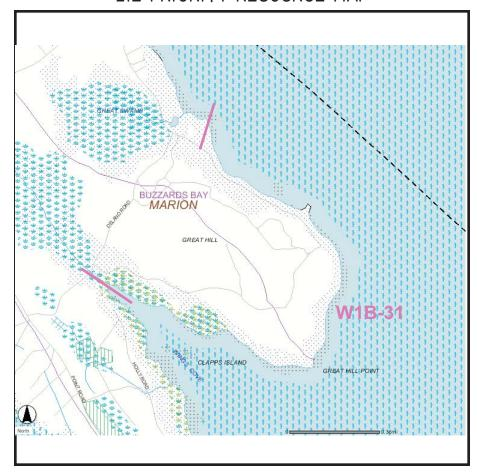


W1B-31 Great Hill Point Bouchard B No. 120 Oil Spill Buzzards Bay, MA

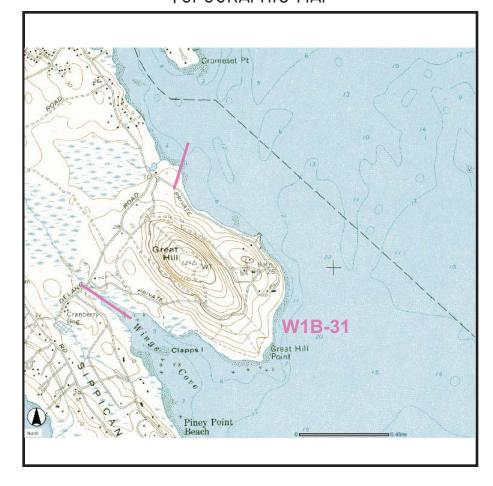
# NATURAL HERITAGE AND ENDANGERED SPECIES MAP



# 2IE PRIORITY RESOURCE MAP



# TOPOGRAPHIC MAP



## LEGEND

NHESP 2005 MA PRIORITY
HABITATS FOR STATE-PROTECTED
RARE SPECIES

NHESP 2005 MA ESTIMATED HABITATS OF RARE WILDLIFE





PHASE II SUPPORTING MAPS

DESIGNED:	DRAWN:	CHECKED:	APPROVED:	FIGURE #:
LAC	JKB	KDT	MJW	MID 31
SCALE:	DATE:	FILE:	PROJECT #:	
AS SHOWN	01/25/06	3871WIB-31	3871-002	

