BOUCHARD B120 RELEASE SHORELINE SEGMENT SUMMARY



5 Lan Drive, Suite 200 Westford, Massachusetts 01886 Tel. (978) 692-1114 Fax (978) 692-1115

GeoInsight Project Number 3871-002

SEGMENT IDENTIFICATION: W1C-10

SEGMENT NAME: Silver Shell Beach

SEGMENT LOCATION: Marion, Massachusetts (Map attached)

MAXIMUM DEGREE OF INITIAL OILING: Clean (Oiling Score: <1.00)

SEGMENT INSPECTION STATUS: Did not pass IRAC criteria endpoints on 08/07/2003 with no further treatment feasible. Passed MCP IRA Inspection on 08/23/2004.

SITE-SPECIFIC INFORMATION

PHYSICAL CHARACTERISTICS:

Primary Shoreline Type/ Geology:

• 1A: Heavily utilized, public recreational sand beaches.

Secondary Shoreline Type/ Geology:

• 1F: Salt marshes.

Hydrogeology:

 Sippican Harbor is located to the east, Sprague's Cove and Peckams Pond to the south, and Buzzards Bay to the southeast.

Bedrock Geology:

 Bedrock underlying this segment is identified undivided granite, gneiss, and schist (Zen, 1983).

ENVIRONMENTAL SENSITIVE RECEPTORS (Identified within 500 feet of segment):

Aquifer: None at segment.

Protected Open Space: At segment.

<u>Public Ground Water Supply Wells</u>: None at segment. <u>Public Surface Water Supply Wells</u>: None at segment.

Areas of Critical Environmental Concern (ACEC): None at segment.

<u>Vernal Pools:</u> None at segment.

<u>Priority Habitats of Rare Species</u>: At segment and adjacent to segment: Buzzards Bay aquatic

environment.

Estimated Habitats of Rare Wildlife: At segment and adjacent to segment: Buzzards Bay aquatic

environment.

Floodplains: At segment: 100-year floodplain.

HUMAN SENSITIVE RECEPTORS (Identified within 500 feet of segment):

Segment Use: Public beaches. Residential dwellings are located within 500 feet of the segment.

The segment is accessible via roadway.

Frequency of Use: Presumably seasonal and year round residential use.

SUMMARY OF INSPECTION ACTIVITIES

WRF INSPECTIONS

(Wildlife Field Reconnaissance- Shoreline or On-Water Observations; Bird Transect Study.)

WRF inspections pertaining to this segment were not conducted.

NRDA FIELD ACTIVITIES SUMMARY

(Natural Resource Damage Assessment)

Note: Includes Shoreline Cleanup Assessment Team (SCAT) inspections and activities. SCAT forms were completed by field inspection teams working under the direction of Unified Command.

DATE	SUMMARY OF INFORMATION RECORDED BY INSPECTION TEAM
05/09/2003	Several trenches excavated to inspect for buried oil on the beach area. Evidence of oil was not
	observed.
05/12/2003	Several tarballs primarily concentrated in two areas were observed. The two areas were
	approximately 2 by 800 feet long with less than 1% surface oil coverage, and approximately 10
	by 100 feet with 1% to 10% surface oil coverage. Tarballs were also observed partially buried
	near a jetty. Oiled wrack and vegetation were observed in marsh area.

IRAC INSPECTIONS

(Unified Command Immediate Response Action Completion inspections and activities.)

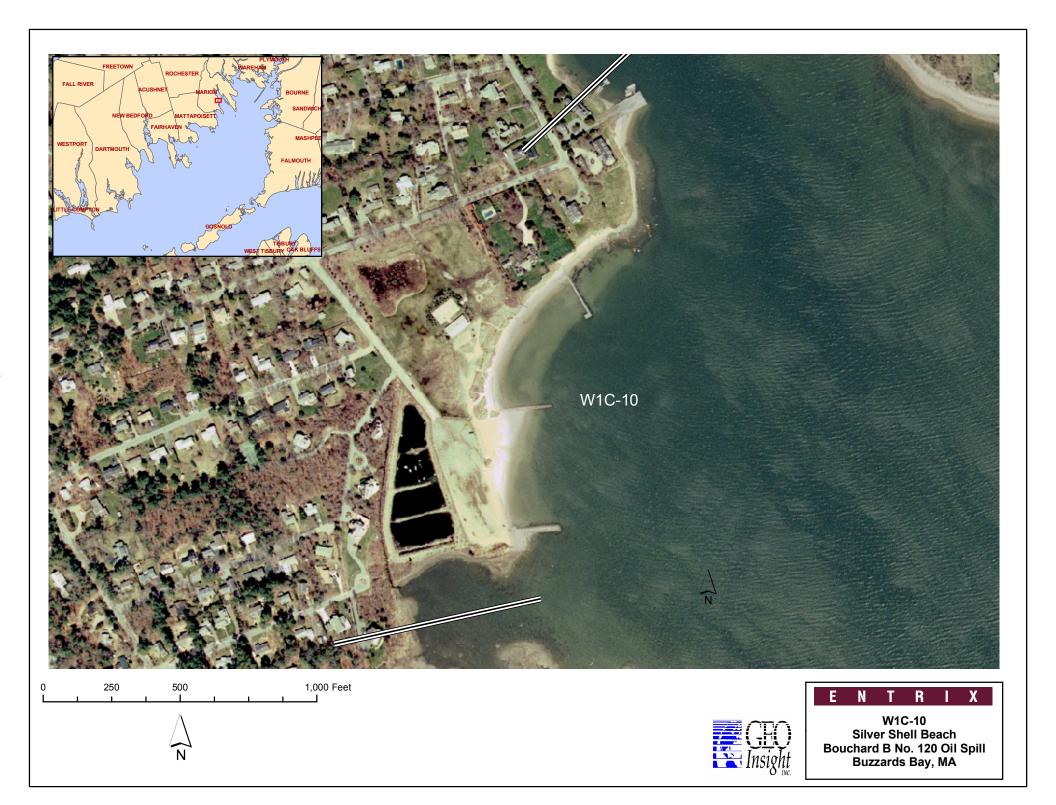
DATE	SUMMARY OF INFORMATION RECORDED BY INSPECTION TEAM				
07/11/2003	33 Segment did not meet IRAC criteria endpoints and further treatment was feasible. Additional				
	cleanup activities, primarily near Water Street, were warranted.				
08/07/2003	7/2003 Cleanup activities evident. Localized oil coating rocks was not easily accessible, therefore				
	natural attenuation was recommended for these areas. Segment did not meet IRAC criteria				
	endpoints but further treatment was not considered feasible.				

MCP FIELD ACTIVITIES SUMMARY

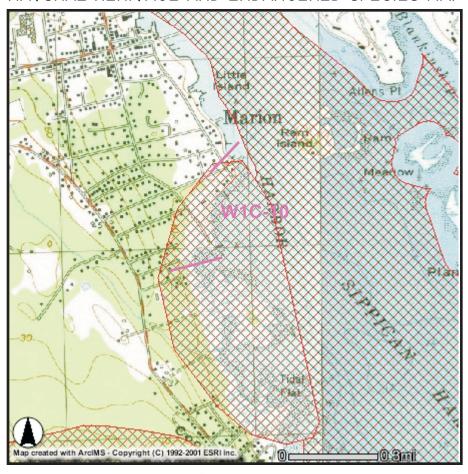
(Massachusetts Contingency Plan inspections and activities under the direction of the Licensed Site Professional-of-Record.)

DATE	SUMMARY OF INFORMATION RECORDED BY INSPECTION TEAM			
08/23/2004	34 Site reconnaissance: Trace tacky dime-sized splatter observed on rocks (approximately every			
	to 15 feet) primarily within an approximate 50-foot long area in the middle intertidal zone ne			
	Jerusalem Road. Trace dried splatter (0.5 to 2 inches in diameter) was observed in the middle			
	intertidal zone at N41°36.473' W70°52.049' and near N41°36.389' W70°51.861'. A hardened			
	non-B120 tar mat was observed, presumably from an oil spill prior to the B120 release.			

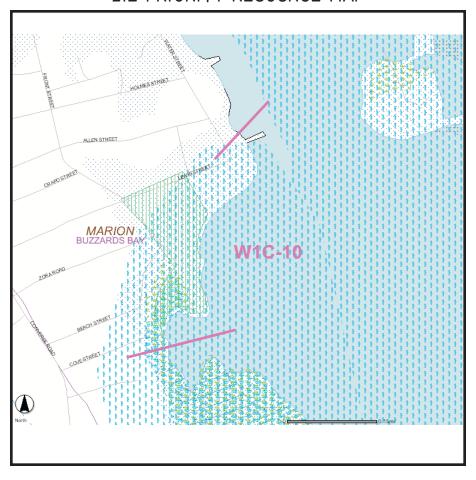
Note: GeoInsight did not receive IRA citizen calls pertaining to this segment.



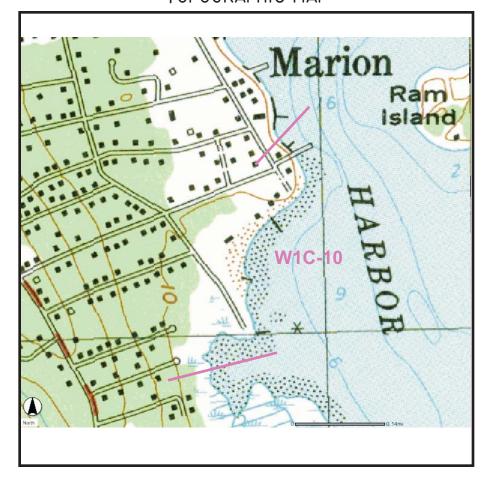
NATURAL HERITAGE AND ENDANGERED SPECIES MAP



2IE PRIORITY RESOURCE MAP



TOPOGRAPHIC MAP



LEGEND

NHESP 2005 MA PRIORITY
HABITATS FOR STATE-PROTECTED
RARE SPECIES

NHESP 2005 MA ESTIMATED HABITATS OF RARE WILDLIFE





PROJECT:

BI20 OIL SPILL

OCATION:

SILVER SHELL BEACH BUZZARDS BAY, MA

TITLE:

PHASE II SUPPORTING MAPS

THAT II GOLL CIVILIA C							
DESIGNED:	DRAWN:	CHECKED:	APPROVED:	FIGURE #:			
LAC	JKB	KDT	MJW	WIC-IO			
SCALE:	DATE:	FILE:	PROJECT #:	WIC-IU			
AS SHOWN	01/25/06	3871WIC-I0	3871-002				

