BOUCHARD B120 RELEASE SHORELINE SEGMENT SUMMARY



5 Lan Drive, Suite 200 Westford, Massachusetts 01886 Tel. (978) 692-1114 Fax (978) 692-1115

GeoInsight Project Number 3871-002

SEGMENT IDENTIFICATION: W1D-04

SEGMENT NAME: Holly Woods/ Peases Point

SEGMENT LOCATION: Mattapoisett, Massachusetts (Map attached)

MAXIMUM DEGREE OF INITIAL OILING: Moderate (Oiling Score: 2.23)

SEGMENT INSPECTION STATUS: Passed IRAC inspection on 06/26/2003.

SITE-SPECIFIC INFORMATION

PHYSICAL CHARACTERISTICS:

Primary Shoreline Type/ Geology:

• 1D: Rip rap seawalls, bulkheads, piers, docks, and pilings.

Secondary Shoreline Type/ Geology:

- 1B: Less utilized semi-public and private sand beaches; and
- 1C: Mixed sand and gravel (pebble to boulder) and rip rap groins (jetties).

Hydrogeology:

• Hillers Cove is located to the north, Fresh Pond Cove to the southwest, and Buzzards Bay to the south and southeast.

Bedrock Geology:

Bedrock underlying this segment is identified as undivided granite, gneiss, and schist (Zen, 1983).

ENVIRONMENTAL SENSITIVE RECEPTORS (Identified within 500 feet of segment):

Aquifer: None at segment.

Protected Open Space: None at segment.

<u>Public Ground Water Supply Wells</u>: None at segment. Public Surface Water Supply Wells: None at segment.

Areas of Critical Environmental Concern (ACEC): None at segment.

Vernal Pools: None at segment.

<u>Priority Habitats of Rare Species</u>: Adjacent to segment: Buzzards Bay aquatic environment. Estimated Habitats of Rare Wildlife: Adjacent to segment: Buzzards Bay aquatic environment.

Floodplains: At segment: 100-year floodplain.

HUMAN SENSITIVE RECEPTORS (Identified within 500 feet of segment):

<u>Segment Use</u>: Private and semi-public beach and marsh. Residential dwellings are located within 500 feet of the segment. A portion of the segment is accessible via roadway.

Frequency of Use: Presumably seasonal and year round residential use.

SUMMARY OF INSPECTION ACTIVITIES

WRF INSPECTIONS

(Wildlife Field Reconnaissance- Shoreline or On-Water Observations; Bird Transect Study.)

DATE	SUMMARY OF INFORMATION RECORDED BY INSPECTION TEAM
05/10/2003	Sporadic patches of oil were observed on beach area. Twenty-nine individual birds (14 different
	species) were observed. Dead or oiled birds were not observed.
05/13/2003	Sporadic patches of oil were observed on beach area. Fifteen individual birds (8 different
	species) were observed. Dead or oiled birds were not observed.
06/03/2003	North part of segment inspected from N41°39.167' W70°45.403' and N41°39.795'
	W70°45.636'. Eleven individual birds (6 different species) were observed. Three birds were
	oiled. Dead birds were not observed.

NRDA FIELD ACTIVITIES SUMMARY

(Natural Resource Damage Assessment)

Note: Includes Shoreline Cleanup Assessment Team (SCAT) inspections and activities. SCAT forms were completed by field inspection teams working under the direction of Unified Command.

DATE	SUMMARY OF INFORMATION RECORDED BY INSPECTION TEAM
05/16/2003	Moderate oiling conditions were observed near Pease's Point. Cleanup crew was on-site during
	the inspection.
05/31/2003	Some splatter observed along granite seawall. Tarballs and tar patties found mixed with and stuck to shells, including some buried shells approximately 2 inches in marsh sediment. Sheen was observed in tidal pools. The surface oil coverage was approximately 1% to 10%. Additional cleanup activities were warranted.
06/04/2003	Some splatter observed along granite seawall and jetties. A few small tarballs and tar patties (approximately 2 to 3 inches in diameter), and an area of pavement (approximately 10 inches in diameter) were observed near the seawall. Light staining on vegetation was observed east of Pease's Point. Cleanup crew was on-site during the inspection.

IRAC INSPECTIONS

(Unified Command Immediate Response Action Completion inspections and activities.)

DATE	SUMMARY OF INFORMATION RECORDED BY INSPECTION TEAM
06/25/2003	Trace splatter observed across the majority of the segment. A heavy concentration of splatter
	was observed near the Pease's Point. The segment did not meet IRAC criteria endpoints and
	further treatment was feasible. Additional cleanup activities were warranted.
06/26/2003	Cleanup crew was on-site during the inspection. Segment met IRAC criteria endpoints.

MCP FIELD ACTIVITIES SUMMARY

(Massachusetts Contingency Plan inspections and activities under the direction of the Licensed Site Professional-of-Record.)

DATE	SUMMARY OF INFORMATION RECORDED BY INSPECTION TEAM
01/22/2004	Phase I characterization activities: Evidence of oil was not observed. Intertidal sediment
	samples were collected from three sample locations (centered around N41°40.679'
	W70°45.767', N41°40.787' W70°45.609', and N41°40.772' W70°45.303', respectively) in the
	intertidal zone. Four samples were collected from the first two locations in the upper intertidal
	zone (W1D04-UIT-01 and W1D04-UIT-02) and from the lower intertidal zone (W1D-LIT-1 and
	W1D04-LIT-02). The samples from the first and second location were centered around
	N41°39.176' W70°45.482' and N41°39.161' W70°45.404', respectively. At the third location,
	three samples were collected from the upper intertidal zone (W1D04-UIT-03), middle intertidal
	zone (W1D04-MID-03), and from the lower intertidal zone (W1D04-LIT-03), and were centered
	around N41°39.425' W70°45.461'. Each sample consisted of three grab samples collected
	approximately 30 feet apart and parallel to the shoreline and were composited in a laboratory.
	The composite samples were analyzed for EPH fractions and PAH by 8270C/SIM analysis.
07/17/2004	IRA Citizen Report of Oil: A resident in Mattapoisett called GeoInsight to report possible
	residual B120 oil on the shoreline.
07/18/2004	IRA Citizen Call Field Response: GeoInsight visited the location of reported oil. Tacky
	(liquid-like) tar patties (approximately 1 to 5 inches in diameter) observed on the surface and
	partially buried in the sandy beach in the upper intertidal zone and weathered tar patties were
	observed in the supratidal zone. Due to the high tide at the time of inspection, the visibility of
	the petroleum-impacted area was limited.
07/19/2004	IRA Citizen Call Field Response: GeoInsight and Gallagher Marine visited the location of
	reported oil. The surficial tacky tar patties were removed from the sandy beach in the upper
	intertidal zone, and several test pits were excavated in the vicinity to determine the extent of
	buried oil in the localized area. The minimum extent of buried oil in the sandy beach was found
	to be in an area approximately 70 by 40 feet, and ranging 6 to 12 inches deep. Pavement
	(approximately 40 by 4 foot area) was observed along the edge of an eroding fringe marsh in the
	lower intertidal zone, and the pavement was creating some sheening. Tarballs and tar patties
	(approximately 1 to 6 inches in diameter) were sporadically found and removed within the
	segment borders, primarily from the shoreline marsh grass. Areas of concern were marked with
	GPS coordinates and flagged. Oil samples from both the sandy beach and marsh were collected
	and submitted for fingerprint analysis.
08/31/2004	IRA Citizen Call Field Response: GeoInsight and MADEP on-site. Two liquid oil patches
	(approximately 4 and 6 inches in diameter) were removed in the upper intertidal zone, and
	MADEP was shown the extent of pavement located on the shoreline fringe marsh. MADEP
	indicated that cleanup was conducted at this location in the summer of 2003 to remove non-B120
	oil. This oiled area was later determined to be attributed to a different spill not related to the
	B120 oil release.

Notes:

- 1. EPH = Extractable Petroleum Hydrocarbons.
- 2. PAH = Polynuclear Aromatic Hydrocarbons.
- 3. SIM = Selected Ion Monitoring.
- 4. MADEP = Massachusetts Department of Environmental Protection.

TABLE 1 SAMPLE SUMMARY BUZZARDS BAY, MASSACHUSETTS SEGMENT: WID-04

Holly Woods/Peases Point, Mattapoisett

Sample ID	ID Date Collected Matrix		Analysis	Laboratory	Sampling	_	Location linates	Sample Location Description	Comments								
	Conected				Program	Latitude	Longitude										
PP-SED-UI- 01	5/7/2003	Sediment	Sadiment	Sadiment	Cadimant	Cadimant	Sadimant	C - 4: t	C - 4: t	C - 4: 4	PAH , TPH, TOC	B&B	NRDA Pre-	N41°39.150'	W70°45.402'	Upper intertidal Zone	
PP-SED-LI- 01	3/1/2003	Seament	ЕРН	GAI	Assessment	1141 39.130	W 70 43.402	Lower intertidal Zone	Composite Samples								
W1D-04-UIT- 01						N41°39.176'	W70°45.482'	Upper intertidal Zone									
W1D-04-LIT- 01					MCP- Phase I Site Assessment	N41°39.176'	W70°45.482'	Lower intertidal Zone									
W1D-04-UIT- 02				GAI		N41°39.160'	W70°45.403'	Upper intertidal Zone									
W1D-04-LIT- 02						N41°39.160'	W70°45.403'	Lower intertidal Zone	Composite Samples								
W1D-04-UIT- 03	1/22/2004	C - 1' 1	PAH EPH			N41°39.425'	W70°45.461'	Upper intertidal Zone									
W1D-04-MID- 03	1/22/2004	Sediment				N41°39.425'	W70°45.461'	Mid-Intertidal Zone									
W1D-04-LIT- 03						N41°39.425'	W70°45.461'	Lower intertidal Zone									
DDD2-UIT- 03						N41°39.425'	W70°45.461'	Upper intertidal Zone	Composite Samples								
DDD2-MID- 03						N41°39.425'	W70°45.461'	Mid-Intertidal Zone	(Duplicate:W1D-04- UIT-3, MID-03, LIT-								
DDD2-LIT- 03						N41°39.425'	W70°45.461'	Lower intertidal Zone	03)								

NOTES:

1. B&B: B&B Laboratories.

2. GAI: Groundwater Analytical, Inc.

TABLE 2 SUMMARY OF ANALYTICAL RESULTS BUZZARDS BAY, MASSACHUSETTS SEGMENT: W1D-04

Holly Woods/Peases Point, Mattapoisett

	PP-SED-UI-01	PP-SED-LI-01	WID04-UIT-01	WID04-LIT-01	WID04-UIT-02	WID04-LIT-02						
			.,, ,, ,,,,				MCP Method 1 Standards			Effects Range-Low		
	Upper Intertidal	Lower Intertidal	Upper Intertidal	Lower Intertidal Sediment	Upper Intertidal	Lower Intertidal				Benchmarks Marine		
Analyte	Sediment	Sediment	Sediment		Sediment	Sediment				Sediments		
	5/7/2002	5/7/2002	1/22/2004	1/22/2004	1/22/2004	1/22/2004						
	5/7/2003	5/7/2003	1/22/2004	1/22/2004	1/22/2004	1/22/2004	S-1 / GW-1	S-1 / GW-2	S-1 / GW-3	ER-L		
ЕРН												
C ₉ -C ₁₈ Aliphatic Hydrocarbons	ND(32)	ND(36)	ND(34)	ND(34)	ND(33)	ND(32)	1,000	1,000	1,000	NA		
C ₁₉ -C ₃₆ Aliphatic Hydrocarbons	ND(32)	ND(36)	ND(34)	ND(34)	ND(33)	ND(32)	2,500	2,500	2,500	NA		
C ₁₁ -C ₂₂ Aromatic Hydrocarbons	ND(32)	ND(36)	ND(34)	ND(34)	ND(33)	ND(32)	200	800	800	NA		
PAH by GC/MS-SIM by	` /	` '	` /	` /	` '	` /						
method 8270C												
Naphthalene	0.00120	0.0014	0.008 j	0.008 j	0.007 j	0.009 j	4	40	500	0.160		
2-Methylnapthalene	0.0006	0.0005	ND(0.011)	ND(0.011)	ND(0.011)	ND(0.011)	4	500	500	0.070		
Acenaphthylene	0.0006	0.0007	ND(0.011)	ND(0.011)	ND(0.011)	ND(0.011)	100	100	100	0.044		
Acenaphthene	0.0004	0.0004	ND(0.011)	ND(0.011)	ND(0.011)	ND(0.011)	20	1,000	1,000	0.016		
Fluorene	0.0005	0.0007	ND(0.011)	ND(0.011)	ND(0.011)	ND(0.011)	400	1,000	1,000	0.019		
Phenanthrene	0.0047	0.0040	ND(0.011)	ND(0.011)	ND(0.011)	ND(0.011)	700	1,000	100	0.240		
Anthracene	0.0011	0.0042	ND(0.011)	ND(0.011)	ND(0.011)	ND(0.011)	1,000	1,000	1,000	0.085		
Fluoranthene	0.0068	0.0078	ND(0.011)	ND(0.011)	ND(0.011)	ND(0.011)	1,000	1,000	1,000	0.600		
Pyrene	0.0077	0.0085	ND(0.011)	ND(0.011)	ND(0.011)	ND(0.011)	1,000	1,000	1,000	0.665		
Benzo(a)anthracene	0.0034	0.0040	ND(0.011)	ND(0.011)	ND(0.011)	ND(0.011)	7	7	7	0.261		
Chrysene	0.0075	0.0061	ND(0.011)	ND(0.011)	ND(0.011)	ND(0.011)	7	7	7	0.384		
Benzo(b)fluoranthene	0.0047	0.0036	ND(0.011)	ND(0.011)	ND(0.011)	ND(0.011)	7	7	7	NA		
Benzo(k)fluoranthene	0.0028	0.0021	ND(0.011)	ND(0.011)	ND(0.011)	ND(0.011)	70	70	70	NA		
Benzo(a)pyrene	0.0035	0.0031	ND(0.011)	ND(0.011)	ND(0.011)	ND(0.011)	2	2	2	0.430		
Indeno(1,2,3-cd)pyrene	0.0036	0.0028	ND(0.011)	ND(0.011)	ND(0.011)	ND(0.011)	7	7	7	NA		
Dibenzo(a,h)anthracene	0.0006	0.0006	ND(0.011)	ND(0.011)	ND(0.011)	ND(0.011)	0.7	0.7	0.7	0.063		
Benzo(g,h,i)perylene	0.0026	0.0022	ND(0.011)	ND(0.011)	ND(0.011)	ND(0.011)	1,000	1,000	1,000	NA		
Total Organic Carbon (%)	0.53	0.20	NS	NS	NS	NS	NA	NA	NA	NA		
Total Petroleum Hydrocarbons	11	19	NS	NS	NS	NS	200	800	800	NA		

NOTES:

- 1. Results in mg/Kg (milligrams per kilogram).
- 2. EPH: Extractable Petroleum Hydrocarbons.
- 3. ND(x): Constituent not detected at practical quantitation limits (PQL) noted in parentheses.
- 4. PAH by GC/MS-SIM: Polynuclear Aromatic Hydrocarbon analysis by Gas Chromatography/Mass Spectrometry with Selected Ion Monitoring.
- 5. j: Estimated concentration/ detected below standard laboratory reporting limits.
- 6. Bold values exceed laboratory PQL.
- 7. ER-L: Effects Range Low (Long and Morgan 1991).
- 8. NA: Not Applicable.
- 9. MCP: Massachusetts Contingency Plan.
- 10. NS: Not Sampled.

TABLE 2 (continued) SUMMARY OF ANALYTICAL RESULTS BUZZARDS BAY, MASSACHUSETTS SEGMENT: W1D-04

Holly Woods/Peases Point, Mattapoisett

	WID04-UIT-03	WID04-MID-03	WID04-LIT-03	DDD2-UIT-03	DDD2-MID-03	DDD2-LIT-03	MCP Method 1 Standards			
Analyte	Upper Intertidal Sediment	Middle Intertidal Sediment	Lower Intertidal Sediment	Upper Intertidal Sediment	Middle Intertidal Sediment				Effects Range-Low Benchmarks Marine Sediments	
	1/22/2004	1/22/2004	1/22/2004	1/22/2004	1/22/2004	1/22/2004	S-1 / GW-1	S-1 / GW-2	S-1 / GW-3	ER-L
ЕРН										
C ₉ -C ₁₈ Aliphatic Hydrocarbons	ND(33)	ND(33)	ND(32)	ND(33)	ND(33)	ND(33)	1,000	1,000	1,000	NA
C ₁₉ -C ₃₆ Aliphatic Hydrocarbons	ND(33)	ND(33)	ND(32)	ND(33)	ND(33)	ND(33)	2,500	2,500	2,500	NA
C ₁₁ -C ₂₂ Aromatic Hydrocarbons	ND(33)	ND(33)	ND(32)	ND(33)	ND(33)	ND(33)	200	800	800	NA
PAH by GC/MS-SIM by										
method 8270C										
Naphthalene	0.008 j	0.008 j	0.008 j	0.010 ј	0.011	0.011	4	40	500	0.160
2-Methylnapthalene	ND(0.011)	ND(0.011)	ND(0.011)	0.007 j	0.007 j	0.007 j	4	500	500	0.070
Acenaphthylene	ND(0.011)	ND(0.011)	ND(0.011)	ND(0.011)	ND(0.011)	ND(0.011)	100	100	100	0.044
Acenaphthene	ND(0.011)	ND(0.011)	ND(0.011)	ND(0.011)	ND(0.011)	ND(0.011)	20	1,000	1,000	0.016
Fluorene	ND(0.011)	ND(0.011)	ND(0.011)	ND(0.011)	ND(0.011)	ND(0.011)	400	1,000	1,000	0.019
Phenanthrene	ND(0.011)	ND(0.011)	ND(0.011)	ND(0.011)	ND(0.011)	ND(0.011)	700	1,000	100	0.240
Anthracene	ND(0.011)	ND(0.011)	ND(0.011)	ND(0.011)	ND(0.011)	ND(0.011)	1,000	1,000	1,000	0.085
Fluoranthene	ND(0.011)	ND(0.011)	ND(0.011)	ND(0.011)	0.007 j	ND(0.011)	1,000	1,000	1,000	0.600
Pyrene	ND(0.011)	ND(0.011)	ND(0.011)	ND(0.011)	0.006 j	ND(0.011)	1,000	1,000	1,000	0.665
Benzo(a)anthracene	ND(0.011)	ND(0.011)	ND(0.011)	ND(0.011)	ND(0.011)	ND(0.011)	7	7	7	0.261
Chrysene	ND(0.011)	ND(0.011)	ND(0.011)	ND(0.011)	ND(0.011)	ND(0.011)	7	7	7	0.384
Benzo(b)fluoranthene	ND(0.011)	ND(0.011)	ND(0.011)	ND(0.011)	ND(0.011)	ND(0.011)	7	7	7	NA
Benzo(k)fluoranthene	ND(0.011)	ND(0.011)	ND(0.011)	ND(0.011)	ND(0.011)	ND(0.011)	70	70	70	NA
Benzo(a)pyrene	ND(0.011)	ND(0.011)	ND(0.011)	ND(0.011)	ND(0.011)	ND(0.011)	2	2	2	0.430
Indeno(1,2,3-cd)pyrene	ND(0.011)	ND(0.011)	ND(0.011)	ND(0.011)	ND(0.011)	ND(0.011)	7	7	7	NA
Dibenzo(a,h)anthracene	ND(0.011)	ND(0.011)	ND(0.011)	ND(0.011)	ND(0.011)	ND(0.011)	0.7	0.7	0.7	0.063
Benzo(g,h,i)perylene	ND(0.011)	ND(0.011)	ND(0.011)	ND(0.011)	ND(0.011)	ND(0.011)	1,000	1,000	1,000	NA
Total Organic Carbon (%)	NS	NS	NS	NS	NS	NS	NA	NA	NA	NA
Total Petroleum Hydrocarbons	NS	NS	NS	NS	NS	NS	200	800	800	NA

NOTES:

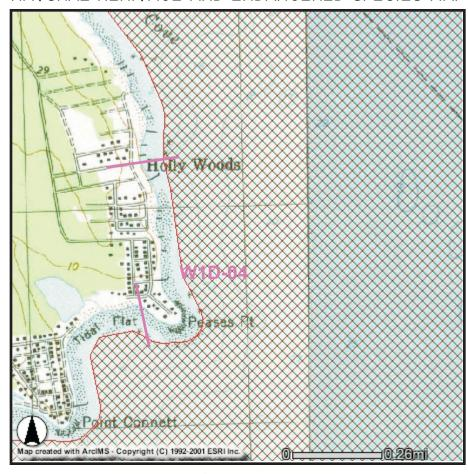
- 1. Results in mg/Kg (milligrams per kilogram).
- 2. EPH: Extractable Petroleum Hydrocarbons.
- 3. ND(x): Constituent not detected at practical quantitation limits (PQL) noted in parentheses.
- 4. PAH by GC/MS-SIM: Polynuclear Aromatic Hydrocarbon analysis by Gas Chromatography/Mass Spectrometry with Selected Ion Monitoring.
- 5. j: Estimated concentration/ detected below standard laboratory reporting limits.
- 6. Bold values exceed laboratory PQL.
- 7. ER-L: Effects Range Low (Long and Morgan 1991).
- 8. NA: Not Applicable.
- 9. MCP: Massachusetts Contingency Plan.
- 10. NS: Not Sampled





W1D-04 Holly Woods/Peases Point Bouchard B No. 120 Oil Spill Buzzards Bay, MA

NATURAL HERITAGE AND ENDANGERED SPECIES MAP

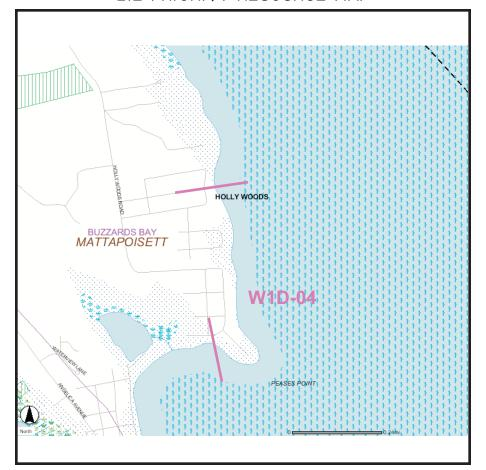


LEGEND

NHESP 2005 MA PRIORITY
HABITATS FOR STATE-PROTECTED
RARE SPECIES

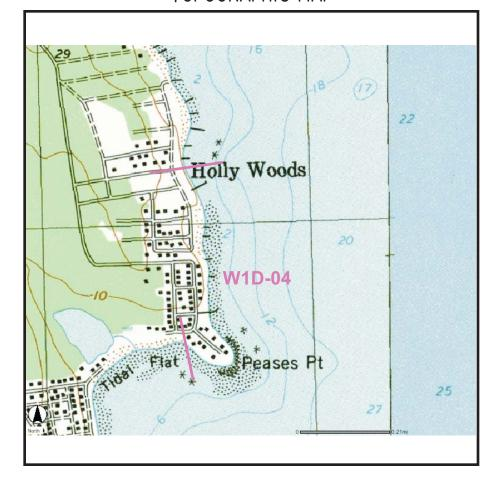
NHESP 2005 MA ESTIMATED HABITATS OF RARE WILDLIFE


2IE PRIORITY RESOURCE MAP

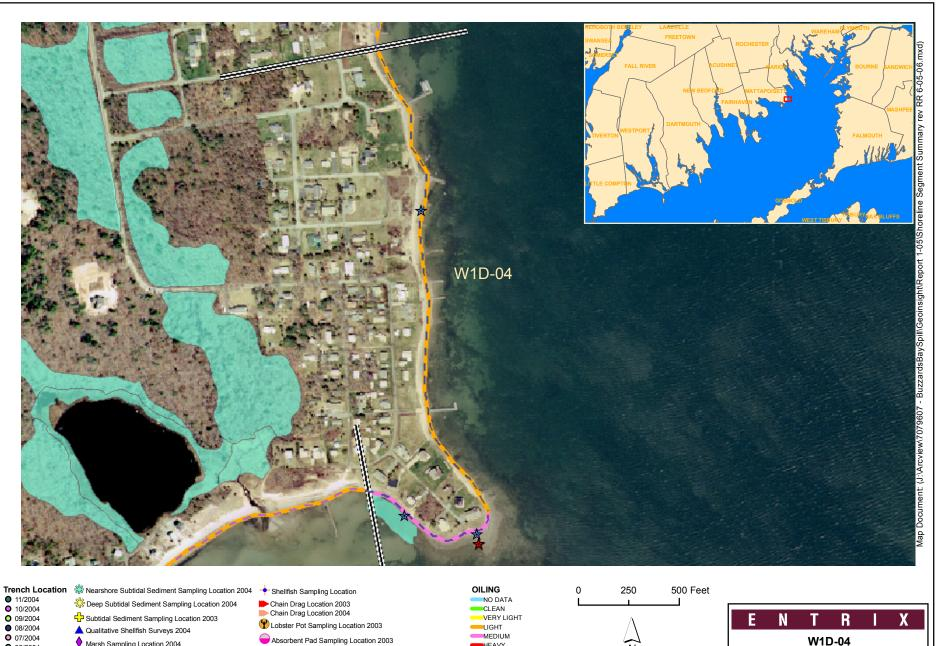




TOPOGRAPHIC MAP









Holly Woods/Peases Point,
Mattapoisett
Comprehensive Activities
Bouchard B No. 120 Oil Spill
Buzzards Bay, MA