

BOUCHARD B120 RELEASE SHORELINE SEGMENT SUMMARY

5 Lan Drive, Suite 200 Westford, Massachusetts 01886 Tel. (978) 692-1114 Fax (978) 692-1115

GeoInsight Project Number 3871-002

SEGMENT IDENTIFICATION: W1D-05

SEGMENT NAME: Point Connett Beach

SEGMENT LOCATION: Mattapoisett, Massachusetts (Map attached)

MAXIMUM DEGREE OF INITIAL OILING: Light (Oiling Score: 2.00)

SEGMENT INSPECTION STATUS: Passed IRAC inspection on 06/25/2003.

SITE-SPECIFIC INFORMATION

PHYSICAL CHARACTERISTICS:

Primary Shoreline Type/ Geology:

- 1B: Less utilized semi-public and private sand beaches.
- Secondary Shoreline Type/ Geology:
 - 1C: Mixed sand and gravel (pebble to boulder) and rip rap groins (jetties); and
 - 1F: Salt marshes.

Hydrogeology:

• Fresh Pond is located behind (north) of the segment. Nye's Cove is located to the southwest, and Buzzards Bay to the southeast.

Bedrock Geology:

 Bedrock underlying this segment is identified as undivided granite, gneiss, and schist (Zen, 1983).

ENVIRONMENTAL SENSITIVE RECEPTORS (Identified within 500 feet of segment):

Aquifer: None at segment.

Protected Open Space: None at segment.

Public Ground Water Supply Wells: None at segment.

Public Surface Water Supply Wells: None at segment.

Areas of Critical Environmental Concern (ACEC): None at segment.

Vernal Pools: None at segment.

Priority Habitats of Rare Species: Adjacent to segment: Buzzards Bay aquatic environment. Estimated Habitats of Rare Wildlife: Adjacent to segment: Buzzards Bay aquatic environment. Floodplains: At segment: 100-year floodplain.

HUMAN SENSITIVE RECEPTORS (Identified within 500 feet of segment):

Segment Use: Based upon inspections conducted under Unified Command, the segment appears to be a private and semi-public area. Residential dwellings are located within 500 feet of the segment. Portions of segment appear to be accessible via roadway.

Frequency of Use: Presumed to be seasonal and year round residential use.

SUMMARY OF INSPECTION ACTIVITIES

WRF INSPECTIONS

(Wildlife Field Reconnaissance- Shoreline or On-Water Observations; Bird Transect Study.)

WRF inspections pertaining to this segment were not conducted.

NRDA FIELD ACTIVITIES SUMMARY

(Natural Resource Damage Assessment)

Note: Includes Shoreline Cleanup Assessment Team (SCAT) inspections and activities. SCAT forms were completed by field inspection teams working under the direction of Unified Command.

DATE	SUMMARY OF INFORMATION RECORDED BY INSPECTION TEAM
05/16/2003	An area of oil (approximately 200 by 3 to 10 feet wide with approximately 11% to 50% surface
	oil coverage) was observed in the middle to upper intertidal zone.
05/24/2003	An area of oil (approximately 2 by 40 feet and approximately 1% to 10% surface oil coverage)
	was observed coating salt marsh. An area of oil (approximately 12 by 30 feet with
	approximately 1% to 10% surface oil coverage) was observed on cobbles. The oil observed in
	the salt marsh was left untouched and natural attenuation was recommended for these areas to
	reduce potential damage to the salt marsh habitat due to cleanup activities. Additional cleanup
	activities on cobbles were warranted.

IRAC INSPECTIONS

(Unified Command Immediate Response Action Completion inspections and activities.)

DATESUMMARY OF INFORMATION RECORDED BY INSPECTION TEAM06/25/2003Some splatter observed on rocks and seawall and was addressed during cleanup activities.
Segment met IRAC criteria endpoints.

MCP FIELD ACTIVITIES SUMMARY

(Massachusetts Contingency Plan inspections and activities under the direction of the Licensed Site Professional-of-Record.)

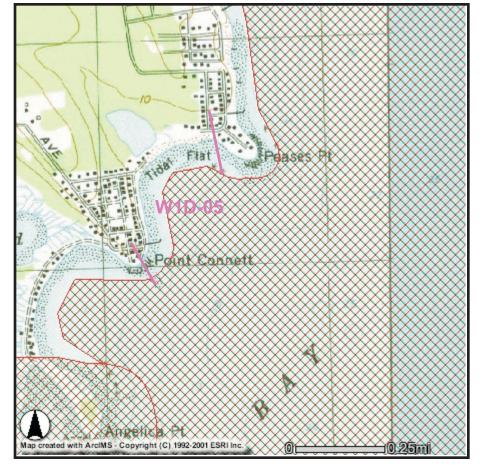
MCP inspections pertaining to this segment were not conducted. GeoInsight did not receive IRA citizen calls pertaining to this segment.



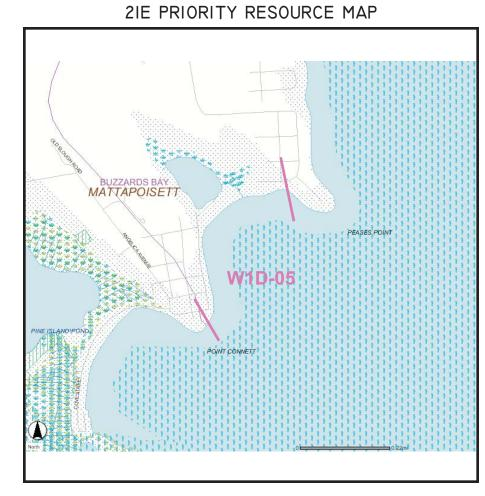




W1D-05 Point Connett Beach Bouchard B No. 120 Oil Spill Buzzards Bay, MA



NATURAL HERITAGE AND ENDANGERED SPECIES MAP



LEGEND

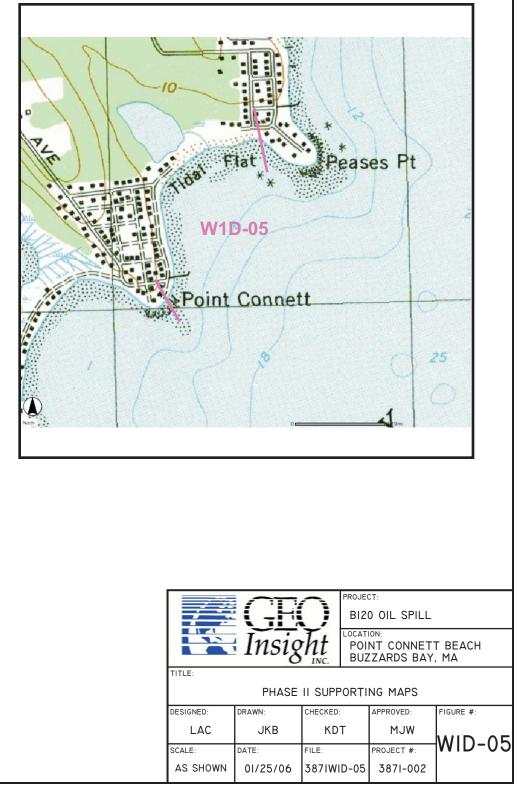


NHESP 2005 MA PRIORITY HABITATS FOR STATE-PROTECTED RARE SPECIES

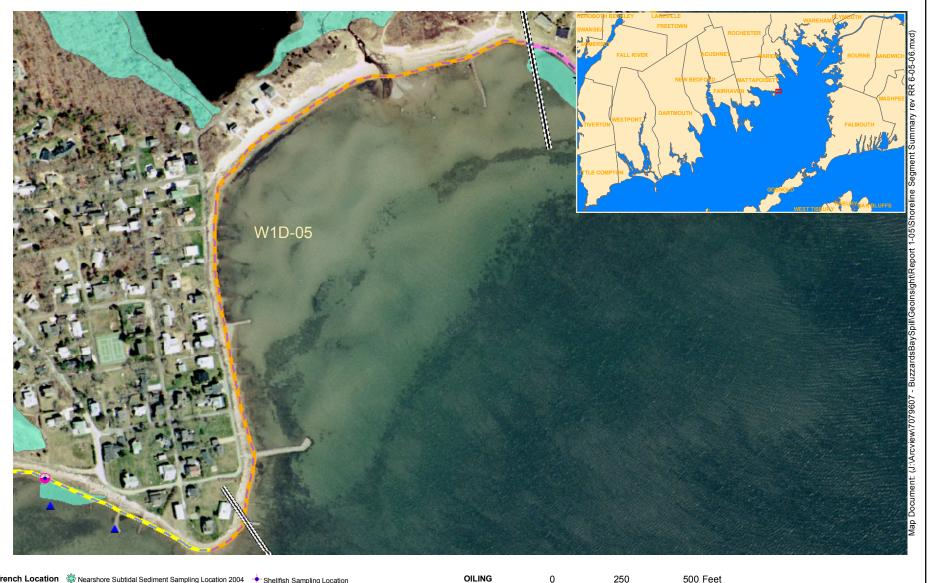
NHESP 2005 MA ESTIMATED HABITATS OF RARE WILDLIFE

DEP MCP 21e Map Legend





TOPOGRAPHIC MAP



- 0 11/2004 0 10/2004
- 09/2004 08/2004
- 07/2004
- 06/2004
- 04/2004 03/2004
- 01/2004
- 12/2003 0 11/2003
- 0 10/2003
- 09/2003
- Thertidal Sediment Sampling Location 2003 Intertidal Sediment Sampling Location 2004

Deep Subtidal Sediment Sampling Location 2004

Subtidal Sediment Sampling Location 2003

A Qualitative Shellfish Surveys 2004

Marsh Core Sampling Location 2004

Marsh Sampling Location 2004

Water Sampling Location 2004

Water Sampling Location 2003

- Trench Location 🗱 Nearshore Subtidal Sediment Sampling Location 2004 + Shellfish Sampling Location
 - Chain Drag Location 2003 Chain Drag Location 2004

 - PLobster Pot Sampling Location 2003
 - Absorbent Pad Sampling Location 2003
 - Dive Sites
 - 🔀 Wetlands
 - Sests 😽
 - Uernal Pool
 - NHESP 2003 Priority Habitats for State-Protected Rare Species
- NO DATA CLEAN VERY LIGHT LIGHT MEDIUM HEAVY IRAC ESI Public-Private Sand Beach (1A/1B) - Mixed Sand and Gravel (1C) Marsh (1F) - Rocky Shoreline (1E)
 - Riprap, Groin, Jetty (1D) Visual Inspection of Marsh Area

0

500 Feet

250

R X Ε Ν Т W1D-05 Point Connett Beach, Mattapoisett **Comprehensive Activities** Bouchard B No. 120 Oil Spill Buzzards Bay, MA